

# Notice of Review: Land South East of Orchard House, Green Lane, Lasswade

## **Determination Report**

Report by Dr Mary Smith Director of Education, Communities and Economy

### 1 Purpose of Report

1.1 The purpose of this report is to provide a framework for the Local Review Body (LRB) to consider a 'Notice of Review' for the erection of a dwellinghouse on land south east of Orchard House, Green Lane, Lasswade.

### 2 Background

- 2.1 Planning application 19/00610/DPP for the erection of a dwellinghouse on land south east of Orchard House, Green Lane, Lasswade was refused planning permission on 12 September 2019; a copy of the decision is attached to this report.
- 2.2 The review has progressed through the following stages:
  - 1 Submission of Notice of Review by the applicant.
  - 2 The Registration and Acknowledgement of the Notice of Review.
  - 3 Carrying out Notification and Consultation.

## **3** Supporting Documents

- 3.1 Attached to this report are the following documents:
  - A site location plan (Appendix A);
  - A copy of the notice of review form, supporting statement and additional statement in response to comments made by representors (Appendix B). Any duplication of information is not attached;
  - A copy of the case officer's report (Appendix C);
  - A copy of the decision notice, excluding the standard advisor notes, issued on 12 September 2019 (Appendix D);
  - A copy of the relevant plans (Appendix E); and
  - A copy of the additional third party representations made in response to the submitted notice of review (Appendix F).
- 3.2 The full planning application case file and the development plan policies referred to in the case officer's report can be viewed online via <u>www.midlothian.gov.uk</u>. All consultation responses, representations and any additional comments made in response to the notice of review can be viewed on this case file.

### 4 Procedures

- 4.1 In accordance with procedures agreed by the LRB, the LRB by agreement of the Chair have:
  - scheduled a site visit for Tuesday 18 February 2020; and
  - determined to progress the review by way of a hearing.
- 4.2 The case officer's report identified that two consultations and 37 representations to the application have been received. As part of the review process the interested parties were notified of the review. 16 (3 support and 13 objections) additional comments have been received from the representors a copy of the representations are attached as Appendix F. Furthermore, an additional objection from a local resident, who did not object to the planning application, has been received. It does not raise any new/additional material planning considerations and is also attached as part of Appendix F (dated 26 January 2020). All the comments can also be viewed online on the electronic planning application/review case file.
- 4.3 The next stage in the process is for the LRB to determine the review in accordance with the agreed procedure:
  - Identify any provisions of the development plan which are relevant to the decision;
  - Interpret them carefully, looking at the aims and objectives of the plan as well as detailed wording of policies;
  - Consider whether or not the proposal accords with the development plan;
  - Identify and consider relevant material considerations for and against the proposal;
  - Assess whether these considerations warrant a departure from the development plan; and
  - State the reason/s for the decision and state any conditions required if planning permission is granted.
- 4.4 In reaching a decision on the case the planning advisor can advise on appropriate phraseology and on appropriate planning reasons for reaching a decision.
- 4.5 Following the determination of the review the planning advisor will prepare a decision notice for issuing through the Chair of the LRB. A copy of the decision notice will be reported to the next LRB for noting.
- 4.6 A copy of the LRB decision will be placed on the planning authority's planning register and made available for inspection online.

## 5 Conditions

5.1 In accordance with the procedures agreed by the LRB at its meeting of 13 June 2017, and without prejudice to the determination of the review, the following conditions have been prepared for the consideration of the LRB if it is minded to uphold the review and grant planning permission.

- 1. Prior to the commencement of development, the following details shall be submitted to and approved in writing by the Planning Authority:
  - a) Details and samples of all proposed external materials of the house;
  - b) Details of the colour of the proposed window frames;
  - c) Details of the colour of the proposed doors;
  - d) Details of the materials of all areas of hardstanding;
  - e) Details of the position, design, materials, dimensions and finish of all walls, fences, gates or other means of enclosure;
  - f) Details of the proposed solar panels, including position and dimensions;
  - g) Proposals for the treatment and disposal of foul and surface water drainage;
  - b) Details of a scheme of landscaping for the site. Details shall include the position, number, size and species of all trees and shrubs that are proposed to be planted, as well as identifying all trees on site which are proposed to be removed and retained;
  - i) A tree survey of the existing trees on site;
  - j) A woodland management plan;
  - betails of the make-up of the sedum roof and maintenance proposals;
  - A proposed topographical plan showing finished ground levels for all buildings and open space in relation to a fixed datum; and
  - m) Proposed cross sections through the site, including through the proposed parking area.

Development shall thereafter be carried out in accordance with the approved details or such alternatives as may be agreed in writing with the Planning Authority.

**Reason**: These details were not submitted as part of the application: to ensure the house is finished in high quality materials; to protect the visual amenity of the surrounding area and conservation area; to ensure the house are provided with adequate amenity; to help integrate the proposal into the surrounding area.

2. Before the new house is occupied, the installation of the means of drainage treatment and disposal in terms of condition 1g) shall be completed to the satisfaction of the Planning Authority.

**Reason**: To ensure that the house is provided with adequate drainage facilities prior to occupation.

3. The landscape plan approved in terms of condition 1h) shall include the details of the Root Protection Areas of all trees to be retained on site as well as tree protection methods. Any excavation within the Tree Protection Areas of the trees to be retained, including works in the construction of the hardstanding, shall be hand dug. 4. The temporary protective fencing approved in the landscape plan as required in condition 5 shall be erected within one month of the date of this permission and shall be retained until the development is completed. Within the area enclosed by the fencing there shall be no excavation, no removal of soil, no placing of additional soil, no storage of any kind, disposal of any waste or fires lit. These works shall be carried out in accordance with BS5838:2012 Trees in Relation to Development.

**Reason for conditions 3 and 4:** To ensure that the trees to be retained are protected from damage during development.

- 5. The landscape plan required in condition 1h) shall include details of new tree planting along the northern boundary of the site to Green Lane to create a broadleaf wooded edge to the site.
- The landscape plan required in condition 1h) shall include details of native hedge planting along all boundaries of the site, or an alternative form of living screen to be agreed by the Planning Authority.

**Reason for conditions 5 and 6**: To ensure appropriate landscaping around the site to help integrate this into the surrounding area.

7. The scheme of landscaping approved in accordance with condition 1h) shall be carried out and completed within six months of the house either being completed or brought into use, whichever is the earlier date. Any trees or hedgerow removed, dying, severely damaged or becoming seriously diseased within five years of planting shall be replaced in the following planting season by trees of a size and species similar to those originally required.

**Reason**: To ensure the landscaping is carried out and becomes successfully established.

8. The woodland management plan approved in condition 1j) shall include details of the management of the existing trees within the site as well as trees to supplement the site.

**Reason**: To ensure appropriate landscaping around the site to help integrate this into the surrounding area.

9. Development shall not begin until details, including a timetable of implementation, of high speed fibre broadband have been submitted to and approved in writing by the Planning Authority. The details shall include delivery of high speed fibre broadband prior to the occupation of each dwellinghouse. The delivery of high speed fibre broadband shall be implemented as per the approved details.

**Reason**: To ensure the quality of the development is enhanced by the provision of appropriate digital infrastructure in accordance with the requirements of policy IT1 of the adopted Midlothian Local Development Plan 2017.

10. Development shall not begin until details of the provision and use of electric vehicle charging stations throughout the development have been submitted to and approved in writing by the Planning Authority. Development shall thereafter be carried out in accordance with the approved details or such alternatives as may be approved in writing by the Planning Authority.

**Reason**: To ensure the development accords with the requirements of policy TRAN5 of the adopted Midlothian Local Development Plan 2017.

11. Development shall not begin until details of a sustainability/biodiversity scheme for the site, including the provision of house bricks and boxes for bats and birds throughout the development has been submitted to and approved in writing by the Planning Authority. Development shall thereafter be carried out in accordance with the approved details or such alternatives as may be approved in writing with the Planning Authority.

**Reason:** To ensure the development accords with the requirements of policy DEV5 of the adopted Midlothian Local Development Plan 2017.

- 12. Development shall not begin until a scheme to deal with any contamination of the site and/or previous mineral workings has been submitted to and approved by the Planning Authority. The scheme shall contain details of the proposals to deal with any contamination and/or previous mineral workings and include:
  - i. the nature, extent and types of contamination and/or previous mineral workings on the site;
  - ii. measures to treat or remove contamination and/or previous mineral workings to ensure that the site is fit for the uses hereby approved, and that there is no risk to the wider environment from contamination and/or previous mineral workings originating within the site;
  - iii. measures to deal with contamination and/or previous mineral workings encountered during construction work; and,
  - iv. the condition of the site on completion of the specified decontamination measures.

Before any part of the site is occupied for residential purposes, the measures to decontaminate the site shall be fully implemented as approved by the Planning Authority.

13. On completion of the decontamination/ remediation works required in condition 12 and prior to any dwellinghouses being occupied on site, a validation report or reports shall be submitted to the Planning Authority confirming that the works have been carried out in accordance with the approved scheme. No part of the development shall be occupied until this report has been approved by the Planning Authority.

**Reason for conditions 12 and 13:** To ensure that any contamination on the site/ground conditions is adequately identified

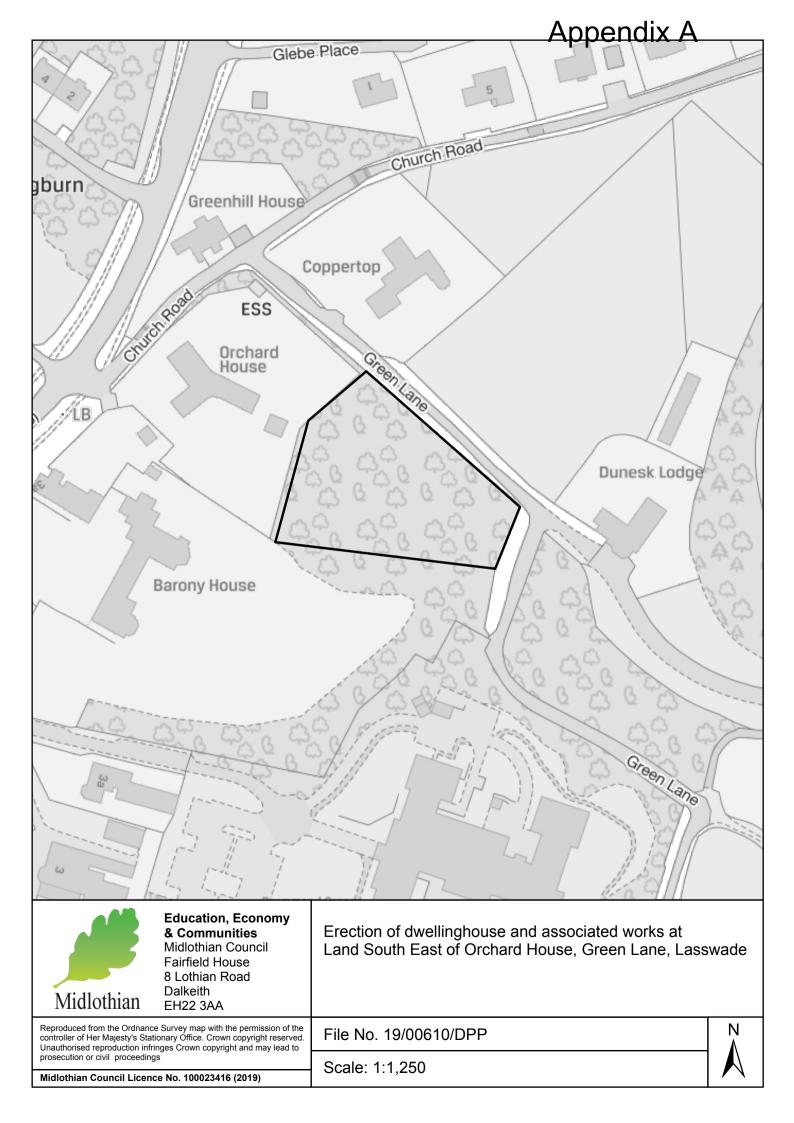
and that appropriate decontamination measures/ground mitigation measures are undertaken to mitigate the identified risk to site users and construction workers, built development on the site, landscaped areas, and the wider environment; to ensure the remediation works are undertaken.

#### 6 Recommendations

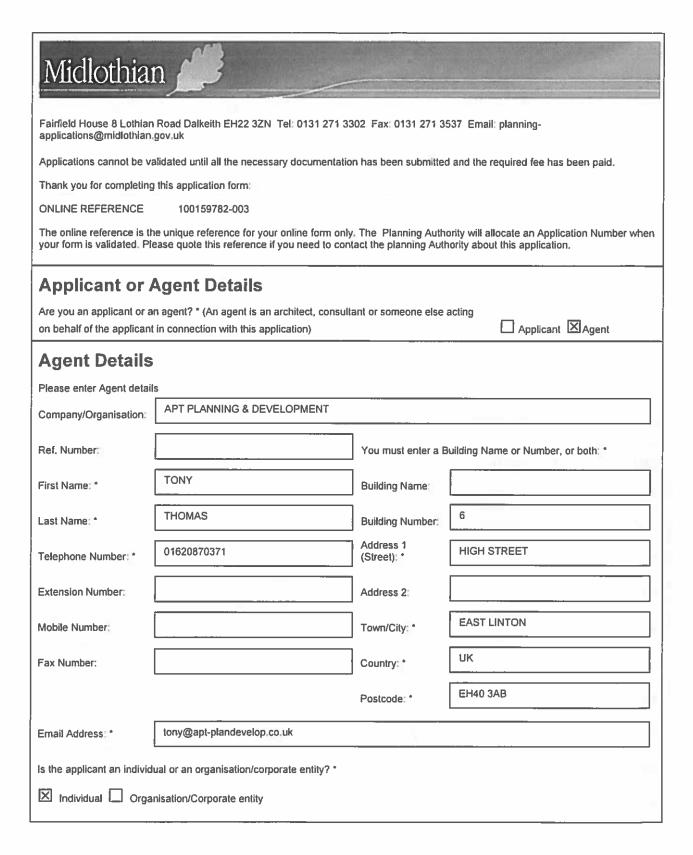
- 6.1 It is recommended that the LRB:
  - a) determine the review; and
  - b) instruct the planning advisor to draft and issue the decision of the LRB through the Chair

Date:	7 February 2020
Report Contact:	Peter Arnsdorf, Planning Manager peter.arnsdorf@midlothian.gov.uk
Tel No:	0131 271 3310

**Background Papers:** Planning application 19/00610/DPP available for inspection online.



# Appendix B



Americant					
Applicant Def					
Please enter Applicant de					
Title:	Mr	You must enter a B	uilding Name or Number, or both: *		
Other Title:		Building Name:			
First Name: *	NEVILLE	Building Number:	6		
Last Name: *	BROWN	Address 1 (Street): *	High Street		
Company/Organisation	c/o apt planning & development ltd.	Address 2:			
Telephone Number: *	07747780852	Town/City: *	East Linton		
Extension Number:		Country: *	United Kingdom		
Mobile Number:		Postcode: *	EH40 3AB		
Fax Number:		]			
Email Address: *	tony@apt-plandevelop.co.uk				
Site Address I	Details				
Planning Authority:	Midlothian Council		_		
Full postal address of the	site (including postcode where available):				
Address 1:					
Address 2:					
Address 3:					
Address 4:					
Address 5:					
own/City/Settlement:					
Post Code:					
Please identify/describe the location of the site or sites					

Please provide a description of your proposal to which your review relates. The description should be the same as given in the application form, or as amended with the agreement of the planning authority: *(Max 500 characters) ERECTION OF DWELLINGHOUSE AND ASSOCIATED WORKS AT LAND SOUTH EAST OF ORCHARD HOUSE, GREEN LANE, LASSWADE  Type of Application Type of Application did you submit to the planning authority? * Application for planning permission (including householder application but excluding application to work minerals). Application for planning permission in principle. Further application Application for paproval of matters specified in conditions.  Athat does your review relate to? *  Refusal Notice. Grant of permission with Conditions imposed. No decision reached within the prescribed period (two months after validation date or any agreed extension) – deemed refusal.  Statement of reasons for seeking a review of the planning subority's decision (or failure to make a decision). Your statement as a documents before the planning authority at the time time to the period documents before the planning authority at the time time date, so it is essential that you produce all of the information you vant the decision-maker to take into account.  PLASE SEE ACCOMPANYING REVIEW STATEMENT		
application form, or as amended with the agreement of the planning authority: * (Max 500 characters) ERECTION OF DWELLINGHOUSE AND ASSOCIATED WORKS AT LAND SOUTH EAST OF ORCHARD HOUSE, GREEN LANE, LASSWADE  Type of Application What type of application did you submit to the planning authority? * Application for planning permission (including householder application but excluding application to work minerals). Application for planning permission in principle. Further application. Application for approval of matters specified in conditions.  What does your review relate to? * Refusal Notice. Grant of permission with Conditions imposed. No decision reached within the prescribed period (two months after validation date or any agreed extension) – deemed refusal.  Statement of freasons for seeking review of the planning authority's decision (or failure to make a decision). Your statement mats at out all matters you consider require to be taken into account. In determining your review. It necessary this can be provided as a separate document in the Supporting Documents section: *     More: you are nulkely to have a further opportunity to add to your statement of appeal at a later date, so it is essential that you produce all of the information you want the decision-maker to take into account.  Putasses out in the supporting Documents' section: *     More you can unlikely to have a further opportunity to add to your statement of appeal at a later date, so it is essential that you produce all of the information you want the decision-maker to take into account.  Putasses exceeded any matters which were not before the appointed officer at the time the decided your application for at the time or that it not being raise detorement in the 5 supporting Documents' section *     Max you raise any new matter which was not before the planning authority at the time it decided your application for at the time synce comparise that the new matter could not have been raised before that time is a consequence of exceptional cincumstances	Description of Proposal	
LANE, LASSWADE         Type of Application         What type of application did you submit to the planning authority?*         Application for planning permission (including householder application but excluding application to work minerals).         Application         Application for planning permission in principle.         Further application.         Application for approval of matters specified in conditions.         What does your review relate to?*         Refusal Notice.         Grant of permission with Conditions imposed.         No decision reached within the prescribed period (two months after validation date or any agreed extension) – deemed refusal.         Statement of reasons for seeking review of the planning authority's decision (or failure to make a decision). Your statement must set out all matters you consider require to be taken into account in determining your review. If necessary this can be provided as a separate document in the Supporting Documents's decision (or failure to make a decision). Your statement must set out all matters you consider require to be taken into account.         You should not however raise any new matter which was not before the planning authority's the time it is decided your application (or at the line entry of determination), unless you can demonstrate that then new matter could not have been raised before that time is a consequence of exceptional circumstances.         PLEASE SEE ACCOMPANYING REVIEW STATEMENT       Yes IN No         Have you raised any matters which were not before the appointed officer at the time the Decetermination o	Please provide a description of your proposal to which your review relates. The description should be the same as given in the application form, or as amended with the agreement of the planning authority: * (Max 500 characters)	
What type of application did you submit to the planning authority? *         Application for planning permission (including householder application but excluding application to work minerals).         Application for planning permission in principle.         Further application.         Application for approval of matters specified in conditions.         What does your review relate to? *         Refusal Notice.         Grant of permission with Conditions imposed.         No decision reached within the prescribed period (two months after validation date or any agreed extension) – deemed refusal.         Statement of reasons for seeking review         You must state in full, why you are a seeking a review of the planning authority's decision (or failure to make a decision). Your statement must state in full, why you are a seeking a review of the planning authority's decision (or failure to make a decision). Your statement must state in full, why you are a seeking a review of the planning authority's decision (or failure to make a decision). Your statement must state in full, why you are may memory or your statement of appeal at a later date, so it is essential that you produce as a separate document in the 'Supporting Documents' section: * (Max 500 characters)         You should not however raise any new matter which was not before the planning authority at the time it decided your application (or at the time or that into each related in the time wither could not have been raised before that lime or the time is a consequence of exceptional circumstances.         PLEASE SEE ACCOMPANYING REVIEW STATEMENT       Yes No         Have you raised an		
Application for planning permission (including householder application but excluding application to work minerals).  Application for planning permission in principle.  Further application.  Application for approval of matters specified in conditions.  What does your review relate to?*  Refusal Notice.  Grant of permission with Conditions imposed. No decision reached within the prescribed period (two months after validation date or any agreed extension) – deemed refusal.  Statement of reasons for seeking review You must state in full, why you are a seeking a review of the planning authority's decision (or failure to make a decision). Your statement must stot at matters you consider require to be taken into account in determining your review. If necessary this can be provided as a separate document in the 'Supporting Documents' section: * (Max 500 characters) Note: you are unlikely to have a further opportunity to add to your statement of appeal at a later date, so it is essential that you produce all of the Information you want the decision-maker to take into account. In the image with the approximation, unless you can demonstrate that the new matter could not have been raised before that ime or that it not being raised before that time is a consequence of exceptional circumstances.  PLEASE SEE ACCOMPANYING REVIEW STATEMENT	Type of Application	
Application for planning permission in principle. Further application. Application for approval of matters specified in conditions.  What does your review relate to?*  Refusal Notice. Grant of permission with Conditions imposed. No decision reached within the prescribed period (two months after validation date or any agreed extension) – deemed refusal.  Statement of reasons for seeking review You must state in full, why you are a seeking a review of the planning authority's decision (or failure to make a decision). Your statement must set out all matters you consider regulte to be taken into account in determining your review. If necessary this can be provided as a separate document in the "Supporting Documents' section:* (Max 500 characters) Note: you are unlikely to have a further opportunity to add to your statement of appeal at a later date, so it is essential that you produce all of the information you want the decision-maker to take into account.  PLEASE SEE ACCOMPANYING REVIEW STATEMENT  PLEASE SEE ACCOMPANYING REVIEW STATEMENT  Yes, you should explain in the box below, why you are raising the new matter, why it was not raised with the appointed officer before	What type of application did you submit to the planning authority? *	
	Application for planning permission (including householder application but excluding application to work minerals).	
Application for approval of matters specified in conditions.  Application for approval of matters specified in conditions.  Application for approval of matters specified in conditions.  Action  Act	Application for planning permission in principle.	
What does your review relate to? *         Refusal Notice.         Grant of permission with Conditions imposed.         No decision reached within the prescribed period (two months after validation date or any agreed extension) – deemed refusal.         Statement of reasons for seeking review         You must state in full, why you are a seeking a review of the planning authority's decision (or failure to make a decision). Your statement must set out all matters you consider require to be taken into account in determining your review. If necessary this can be provided as a separate document in the "Supporting Documents" section: * (Max 500 characters)         Note: you are unlikely to have a further opportunity to add to your statement of appeal at a later date, so it is essential that you produce all of the information you want the decision, unless you can demonstrate that the new matter could not have been raised before that time is a consequence of exceptional circumstances.         PLEASE SEE ACCOMPANYING REVIEW STATEMENT         Have you raised any matters which were not before the appointed officer at the time the Determination on your application was made?*         Yes, you should explain in the box below, why you are raising the new matter, why it was not raised with the appointed officer before	Further application.	
Refusal Notice.   Grant of permission with Conditions imposed.   No decision reached within the prescribed period (two months after validation date or any agreed extension) – deemed refusal.   Statement of reasons for seeking review You must state in full, why you are a seeking a review of the planning authority's decision (or failure to make a decision). Your statement must set out all matters you consider require to be taken into account in determining your review. If necessary this can be provided as a separate document in the 'Supporting Documents' section: * (Max 500 characters) Note: you are unlikely to have a further opportunity to add to your statement of appeal at a later date, so it is essential that you produce all of the information you want the decision-maker to take into account. You should not however raise any new matter which was not before the planning authority at the time it decided your application (or at the time expiry of the period of determination), unless you can demonstrate that the new matter could not have been raised before that time is a consequence of exceptional circumstances.   PLEASE SEE ACCOMPANYING REVIEW STATEMENT   Have you raised any matters which were not before the appointed officer at the time the better invalue on your application was made?*	Application for approval of matters specified in conditions.	
Grant of permission with Conditions imposed.     No decision reached within the prescribed period (two months after validation date or any agreed extension) – deemed refusal.     Statement of reasons for seeking review You must state in full, why you are a seeking a review of the planning authority's decision (or failure to make a decision). Your statement must set out all matters you consider require to be taken into account in determining your review. If necessary this can be provided as a separate document in the 'Supporting Documents' section: * (Max 500 characters) Note: you are unlikely to have a further opportunity to add to your statement of appeal at a later date, so it is essential that you produce all of the information you want the decision-maker to take into account. You should not however raise any new matter which was not before the planning authority at the time it decided your application (or at the time expiry of the period of determination), unless you can demonstrate that the new matter could not have been raised before that time or that it not being raised before that time is a consequence of exceptional circumstances. PLEASE SEE ACCOMPANYING REVIEW STATEMENT     Have you raised any matters which were not before the appointed officer at the time the Determination on your application was made? *	What does your review relate to? *	
No decision reached within the prescribed period (two months after validation date or any agreed extension) – deemed refusal.         Statement of reasons for seeking review         You must state in full, why you are a seeking a review of the planning authority's decision (or failure to make a decision). Your statement must set out all matters you consider require to be taken into account in determining your review. If necessary this can be provided as a separate document in the 'Supporting Documents' section: * (Max 500 characters)         Note: you are unlikely to have a further opportunity to add to your statement of appeal at a later date, so it is essential that you produce all of the information you want the decision-maker to take into account.         You should not however raise any new matter which was not before the planning authority at the time it decided your application (or at the time expity of the period of determination), unless you can demonstrate that the new matter could not have been raised before that time is a consequence of exceptional circumstances.         PLEASE SEE ACCOMPANYING REVIEW STATEMENT       Yes X No         Have you raised any matters which were not before the appointed officer at the time the Determination on your application was made? *       Yes you should explain in the box below, why you are raising the new matter, why it was not raised with the appointed officer before	Kefusal Notice.	
Statement of reasons for seeking review         You must state in full, why you are a seeking a review of the planning authority's decision (or failure to make a decision). Your statement must set out all matters you consider require to be taken into account in determining your review. If necessary this can be provided as a separate document in the 'Supporting Documents' section: * (Max 500 characters)         Note: you are unlikely to have a further opportunity to add to your statement of appeal at a later date, so it is essential that you produce all of the information you want the decision-maker to take into account.         You should not however raise any new matter which was not before the planning authority at the time it decided your application (or at the time expiry of the period of determination), unless you can demonstrate that the new matter could not have been raised before that time is a consequence of exceptional circumstances.         PLEASE SEE ACCOMPANYING REVIEW STATEMENT         Have you raised any matters which were not before the appointed officer at the time the Determination on your application was made? *         If yes, you should explain in the box below, why you are raising the new matter, why it was not raised with the appointed officer before	Grant of permission with Conditions imposed.	
You must state in full, why you are a seeking a review of the planning authority's decision (or failure to make a decision). Your statement must set out all matters you consider require to be taken into account in determining your review. If necessary this can be provided as a separate document in the 'Supporting Documents' section: * (Max 500 characters) Note: you are unlikely to have a further opportunity to add to your statement of appeal at a later date, so it is essential that you produce all of the information you want the decision-maker to take into account. You should not however raise any new matter which was not before the planning authority at the time it decided your application (or at the time expiry of the period of determination), unless you can demonstrate that the new matter could not have been raised before that time is a consequence of exceptional circumstances.  PLEASE SEE ACCOMPANYING REVIEW STATEMENT Have you raised any matters which were not before the appointed officer at the time the Determination on your application was made? *  f yes, you should explain in the box below, why you are raising the new matter, why it was not raised with the appointed officer before	No decision reached within the prescribed period (two months after validation date or any agreed extension) – deemed refusal.	
must set out all matters you consider require to be taken into account in determining your review. If necessary this can be provided as a separate document in the 'Supporting Documents' section: * (Max 500 characters) Note: you are unlikely to have a further opportunity to add to your statement of appeal at a later date, so it is essential that you produce all of the information you want the decision-maker to take into account. You should not however raise any new matter which was not before the planning authority at the time it decided your application (or at the time expiry of the period of determination), unless you can demonstrate that the new matter could not have been raised before that time is a consequence of exceptional circumstances. PLEASE SEE ACCOMPANYING REVIEW STATEMENT Have you raised any matters which were not before the appointed officer at the time the Determination on your application was made?*	Statement of reasons for seeking review	
all of the information you want the decision-maker to take into account. You should not however raise any new matter which was not before the planning authority at the time it decided your application (or at the time expiry of the period of determination), unless you can demonstrate that the new matter could not have been raised before that ime or that it not being raised before that time is a consequence of exceptional circumstances. PLEASE SEE ACCOMPANYING REVIEW STATEMENT Have you raised any matters which were not before the appointed officer at the time the Determination on your application was made? * If yes, you should explain in the box below, why you are raising the new matter, why it was not raised with the appointed officer before		
the time expiry of the period of determination), unless you can demonstrate that the new matter could not have been raised before that time or that it not being raised before that time is a consequence of exceptional circumstances.          PLEASE SEE ACCOMPANYING REVIEW STATEMENT         Have you raised any matters which were not before the appointed officer at the time the         Determination on your application was made? *         If yes, you should explain in the box below, why you are raising the new matter, why it was not raised with the appointed officer before	Note: you are unlikely to have a further opportunity to add to your statement of appeal at a later date, so it is essential that you produc all of the information you want the decision-maker to take into account.	e
Have you raised any matters which were not before the appointed officer at the time the Yes X No Determination on your application was made? *		
Determination on your application was made? *	PLEASE SEE ACCOMPANYING REVIEW STATEMENT	٦
Determination on your application was made? *		Ľ
Determination on your application was made? *		
Determination on your application was made? *		
f yes, you should explain in the box below, why you are raising the new matter, why it was not raised with the appointed officer before your application was determined and why you consider it should be considered in your review: * (Max 500 characters)	Have you raised any matters which were not before the appointed officer at the time the Ves No Determination on your application was made? *	
	If yes, you should explain in the box below, why you are raising the new matter, why it was not raised with the appointed officer before your application was determined and why you consider it should be considered in your review; * (Max 500 characters)	1

Please provide a list of all supporting documents, materials and evidence which you wish to submit with your notice of review and intend to rely on in support of your review. You can attach these documents electronically later in the process: " (Max 500 characters)						
REVIEW STATEMENT; LETTER FROM TRANSPORT CONSULTANT (TRANSPORT PLANNING); PLANNING SUPPORT STATEMENT; ALL DRAWINGS ASSOCIATED WITH THE ORIGINAL APPLICATION FOR PLANNING PERMISSION (19/00610/DPP); DECISION NOTICE FOR 19/00610/DPP; DELEGATED REPORT FOR 19/00610/DPP;						
Application Details						
Please provide details of the application and decision.						
What is the application reference number? *	19/00610/DPP					
What date was the application submitted to the planning authority? *	17/07/2019					
What date was the decision issued by the planning authority? *	13/09/2019					
Review Procedure						
The Local Review Body will decide on the procedure to be used to determine your review and may at any time during the review process require that further information or representations be made to enable them to determine the review. Further information may be required by one or a combination of procedures, such as: written submissions; the holding of one or more hearing sessions and/or inspecting the land which is the subject of the review case.						
Can this review continue to a conclusion, in your opinion, based on a review of the relevant information provided by yourself and other parties only, without any further procedures? For example, written submission, hearing session, site inspection. *						
Please indicate what procedure (or combination of procedures) you think is most appropriate for the handling of your review. You may select more than one option if you wish the review to be a combination of procedures.						
Please select a further procedure *						
Holding one or more hearing sessions on specific matters						
Please explain in detail in your own words why this further procedure is required and the matters set out in your statement of appeal it will deal with? (Max 500 characters)						
WE RESPECTFULLY REQUEST THAT THAT A HEARING IS HELD TO BEST EXAMINE THE FACTS OF THIS LOCAL REVIEW APPEAL.						
In the event that the Local Review Body appointed to consider your application decides to inspect the site, in your opinion:						
Can the site be clearly seen from a road or public fand? *						
Is it possible for the site to be accessed safely and without barriers to entry? *						

Checklist – Application for Notice of Review					
Please complete the following checklist to make sure you have provided all the necessary information in support of your appeal. Failure to submit all this information may result in your appeal being deemed invalid.					
Have you provided the name and address of the applicant?. *	X Yes 🗋 No				
Have you provided the date and reference number of the application which is the subject of this review? •	X Yes 🗋 No				
If you are the agent, acting on behalf of the applicant, have you provided details of your name and address and indicated whether any notice or correspondence required in connection with the review should be sent to you or the applicant? *	X Yes No N/A				
Have you provided a statement setting out your reasons for requiring a review and by what procedure (or combination of procedures) you wish the review to be conducted? *	X Yes No				
Note: You must state, in full, why you are seeking a review on your application. Your statement must set out all matters you consider require to be taken into account in determining your review. You may not have a further opportunity to add to your statement of review at a later date. It is therefore essential that you submit with your notice of review, all necessary information and evidence that you rely on and wish the Local Review Body to consider as part of your review.					
Please attach a copy of all documents, material and evidence which you intend to rely on (e.g. plans and Drawings) which are now the subject of this review *	X Yes No				
Note: Where the review relates to a further application e.g. renewal of planning permission or modification, variation or removal of a planning condition or where it relates to an application for approval of matters specified in conditions, it is advisable to provide the application reference number, approved plans and decision notice (if any) from the earlier consent.					
Declare – Notice of Review					
I/We the applicant/agent certify that this is an application for review on the grounds stated.					
Declaration Name: Mr TONY THOMAS					
Declaration Date: 09/12/2019					





# **Review Statement**

On behalf of

Mr & Mrs Neville Brown

**Application Reference: 19/00610/DPP** 

Erection of dwellinghouse;

Green Lane, Lasswade

December 2019

# apt planning & development

6 High Street East Linton East Lothian EH40 3AB Tel: 01620 870 371 tony@apt-plandevelop.co.uk

#### Executive Summary

- a. This appeal to the Local Review Body is lodged following the refusal of application 19/00610/DPP on 12<sup>th</sup> September 2019. Disappointingly, there was **no engagement** from the case officer during the determination of this application (despite requests). There was no opportunity to discuss the key elements of the application, whether policy, design, access, layout or landscape related.
- b. The Local Review Panel has the advantage of looking at the application afresh and not necessarily hamstrung by policies which may have led the case officer to the conclusion that there was no other possible outcome (due mainly to Green Belt policies).
- c. The Local Review Panel may consider that the design, layout and location of the proposed development are such that they will not conflict with the objectives of the Green Belt, and despite not adhering to the strict criteria of Policy ENV1, warrant an exception being made.
- d. The Panel is able to take a more holistic view, and determine that in-the-round, the application represents an excellent and innovative sustainable design solution for the site and should be granted planning permission. This would not suggest that the case office and planning team got it wrong, more that the LRB is in a position to adopt a slightly different approach.
- e. The Local Review Body, in determining another nearby application at School Brae, concluded in February 2018 that "The proposed dwelling by means of its siting, form, design and materials fits into the landscape and is not detrimental to the green belt, special landscape area or conservation area and as such does not undermine the spirit of those development plan policies designed to protect the local landscape and green belt". We drew a similar conclusion when preparing the application at Green Lane in seeking to justify the proposals as an exception to planning policy.
- f. The committee report accepts that the application represents an excellent, site specific design and that the proposed new home would not have a detrimental impact on the character or setting on the Conservation Area or the listed Barony House. Surely by association, this assessment also clarifies that the proposal cannot have a detrimental impact on the setting, character or objective of the Edinburgh Green Belt and that the reason for refusal is planted solely in the implementation of an intransigent planning policy.





#### Proposed Residential Development - Land at Green Lane, Lasswade

- g. The three reasons for refusal cite concerns around green belt, privacy/amenity and access/road safety issues.
  - a. As the planning support statement outlines, we do not believe that the site contributes to the green belt and that should the new home be built it would have no detrimental impact on the character or objectives of the Edinburgh Green Belt.
  - b. The site benefits from an established mature boundary to Barony House. We do not believe that the completed development would have any detrimental impact on the privacy or amenity of Barony House, but if it was felt greater protection was required, this could easily be achieved through additional planting or the introduction of a more substantial fence. Engagement during the determination period would have clarified this.
  - c. As the submission by consultants 'Transport Planning' clarifies, the site already has a right of access and the addition of a new home here would not have any detrimental impact on the capacity or safety of Green Lane or Church Road. Given the existing access rights, (the applicant owns Green Lane in addition to the application site) there would be no net detriment. If it was deemed beneficial, the applicant is able to introduce a passing place(s) along Green Lane (though unnecessary in our professional opinion).

Given the existing access ownership and hence rights, the third reason for refusal is not competent. Engagement during the determination period would have clarified this.



#### Introduction

- apt planning & development has prepared this Review Statement on behalf of Mr & Mrs Neville and Maggie Brown with regards to application 19/00610/DPP seeking planning permission for the erection of a new home at Green Lane, Lasswade. The application was refused via delegated powers on 12<sup>th</sup> September 2019.
- 2. The appeal site was previously part of the grounds of the adjacent Barony House, a property that the appellants used to own. They retained the appeal site when they sold the main house and gardens. Mr & Mrs Brown still live locally in Kevock (in rented accommodation) and are seeking to build this home so that they can remain in the area for many years to come.
- 3. The proposed home has been designed to the highest standards both in terms of the quality of the design and finishes, but also with regards to making the property as sustainable and environmentally friendly as possible.



The site at Green Lane already benefits from an existing access bringing vehicles in from the south end of the site. The grounds of Barony House are to the left of the photograph, and although already well screened, the appellant would be willing to supplement this boundary with further planting if additional boundary treatment was deemed necessary. This could have been clarified during the determination period but the case officer would not engage with either the applicant or APT Planning & Development.



Midlothian Local Review Body - Review Statement Application 19/00610/DPP Proposed Residential Development - Land at Green Lane, Lasswade

- 4. The appeal site is generally flat, rising from south-west to north-east enabling this innovate design to promote a building that sits into the natural contours of the site. It is essentially invisible from outwith the site and nestles within an existing clearing in the site. It is and will be an attractive and appropriate plot on which to site a new house of an appropriate size and design. The site is only visible from a short stretch of Green Lane. This glimpsed view can easily be mitigated with the planting of a hedgerow comprising indigenous species to match local planting. Again this could have been addressed during the determination period had it been raised as a genuine and credible concern.
- 5. Mr & Mrs Brown feel strongly that the reasons for refusal (and Officers Report) takes a very inflexible and overly restrictive approach to this application and specifically the implications of development in the Green Belt and that when put in its correct context, the application should have been granted planning permission.
- 6. Indeed the officer report agrees that the design is acceptable and that the development would not have a detrimental impact on the Conservation Area or Listed Barony House. It must surely follow that the proposal will not have any detrimental impact on the character or objectives of the Edinburgh Green Belt other than by its mere existence, a somewhat draconian and binary approach to the implementation of planning policy.
- 7. For further clarification, page 1 of the Officer Report also states that "the side and front elevations will be fully visible". It is worth noting that they would only be visible from within the site. The comment is made in the context of the rear elevation being invisible because it is built into the slope of the site.
- 8. Similarly on page 1, the report refers to "two parking spaces are proposed by the new vehicular access". The access will be an upgrading of the existing site access and will not be a new access. This is an important clarification in the context of the third reason for refusal.
- 9. Unusually for an application of this type, there were a number of letters supporting the proposal. Mr & Mrs Brown are long-term residents of the Kevock area and many neighbours and other locals were aware and supportive of the plans for a modest, attractive and innovatively designed new home at this location. The letters of support reflected this stance, noting the lack of visibility, the limited impact on the road network as well as the imaginative and attractive design characteristics.
- 10. Those letters objecting to the development cited green belt policy (dealt with later in this statement), loss of trees (not relevant to this proposal no additional trees will be lost) and traffic concerns (also dealt with later and in the submission by Transport Planning). Beyond these three key topics and as acknowledged in the Officer Report, there were no credible planning reasons submitted.
- 11. Consequently, we are lodging this Notice of Review and supporting statement seeking a Local Review of the merits of the application and initial decision reached.



### Midlothian Local Review Body - Review Statement Application 19/00610/DPP Proposed Residential Development - Land at Green Lane, Lasswade

12. The remainder of this Review Statement does not seek to repeat what was written in support of the application for planning permission (all the documents are submitted as part of this LRB process) but will seek to address the three reasons for refusal.

## **Site History & Context**

- 13. Other than the previous tree removal permissions (the appellant is not seeking to remove any additional trees as part of this proposal) there is no immediate relevant planning history.
- 14. However, and as the supporting information states, there is nearby precedent of new homes in similar green belt locations being permitted (Orchard House and School Brae whilst other attempts at building new homes in the area have been refused.
- 15. The officer quite correctly states that good design cannot, in itself be the sole exceptional reason why development could be deemed acceptable in an otherwise unacceptable location, and we agree.
- 16. In this instance it is a very particular design, aided by the site characteristics, the sloping site, existing mature boundary planting and sustainable design principles that, aligned to the fact that the site does not fulfil a role in meeting green belt objectives, allowed us to view the site in a different context. This was not a spurious, speculative application; we fully understand the context and believe it to be a justifiable exception.

### **Proposed Development**

- 17. As the application documents submitted alongside this appeal illustrate, the application was for the development of a single-storey dwelling house on a vacant area of land immediately to the east of Barony House, Lasswade.
- 18. The house is to be positioned roughly in the middle of the site, built into the rising landform to the north-east, with all principle rooms facing south-west across the site and essentially away from Barony House. The sloping site, married to the proposed design, enables the delivery of an attractive, innovative and sustainable single-storey building, not seen from outwith the site. As stated the officer report accepts that the design is acceptable.
- 19. It is somewhat of an anomaly that the site lies in the Edinburgh Green Belt (it does not demonstrate or perform any of the characteristics or objectives of a greenbelt site). The proposals represent a well-designed site-specific solution and again, there is no dispute over the proposed layout and design of these proposals.





- 20. Scottish Planning Policy (SPP) supports sustainable development and encourages a design-led approach. We have no doubt that the proposal at Green Lane will also meet the six qualities of a successful place (though clearly on a small scale).
  - The modern, innovate design will be distinctive;
  - It will create a safe and pleasant environment, having a southerly aspect and set within a safe and secure neighbourhood containing a number of nearby homes;
  - The design will be **visually welcoming**, providing an interesting and attractive focus, especially as it reveals itself, being well-integrated into the site and surrounding area;
  - The new home would be adaptable, enabling a number of layout options whilst also adapting to modern sustainable and energy efficient technologies;
  - The new home will be resource efficient and is designed specifically with this in mind, and with every intention of being off-grid with the potential to offload surplus energy back to the grid; and
  - Given its location, in close proximity to the centre of Lasswade, it will encourage walking, cycling and efficient use of transport.

## Application 19/00610/DPP

21. Application 19/00610/DPP was validated on 12<sup>th</sup> July 2019. The application was subsequently refused through delegated powers on 12<sup>th</sup> September 2019, the last day of the two month statutory determination period and disappointingly with no engagement from the case officer in the intervening period and despite numerous requests. There were three reasons for refusal and we address these in turn below;

#### Reason 1

It has not been demonstrated that the house is required for the furtherance of an established Green Belt activity, nor that there are material planning considerations to otherwise justify approval of the proposal. The proposal is therefore contrary to policy ENV1 of the adopted Midlothian Local Development Plan 2017.

- 22. At no stage in the process have we tried to justify the proposals in line with Policy ENV1 we acknowledged from the outset that the proposal cannot fit into the criteria of the policy.
- 23. Our stance has been two-fold;
  - i. that the site does not perform the role as defined for the Green Belt, but it's allocation is more a result of a wider, blanket designation that does not take account of a site's specific location and characteristics; and



Midlothian Local Review Body - Review Statement

Application 19/00610/DPP

Proposed Residential Development - Land at Green Lane, Lasswade

- ii. that the site and proposed design is worthy of encouraging an exception to the apparent policy restrictions.
- 24. Planning policy is a framework and guide to how development management should respond to applications. It does not present hard and fast rules for how applications must be considered. As has been seen elsewhere in Midlothian and in close proximity to the appeal site, exceptions can be made where the specific circumstances dictate.
- 25. We therefore contend that this is such a site and such a set of circumstances where the proposed development is appropriate and warrants an exception being made.
- 26. The proposals must respond to its green belt location. Planning policy at all levels seeks to protect the integrity and role of the Edinburgh Green Belt, a role that is defined at Policy ENV2 of the South East Scotland Strategic Plan as follows:
  - To maintain the identity of the city by clearly establishing its physical boundaries and preventing coalescence;
  - To provide countryside for recreation;
  - To maintain the landscape setting of the city; and
  - To protect the setting of neighbouring towns.
- 27. The proposals at Green Lane will not compromise the aims and objectives of the Edinburgh Green Belt.
  - the site does not help define Edinburgh (or Lasswade);
  - nor does it help maintain the landscape setting of Edinburgh or any other settlement;
  - the development of the site would not increase the risk of coalescence; and
  - the site plays no role in providing for countryside recreation nor does it have the potential to do so. Whatever role it may play will not be altered by the proposal.
- 28. The specific circumstances of these proposals warrant an exception. The site does not exhibit any characteristics of a countryside/greenbelt location, being far more compatible with the suburban character of the neighbourhood. The development of a new home at this location would not be out of place and would be in-keeping with its immediate and wider context.
- 29. Housing per se is not a non-conforming use in the greenbelt. Homes exist throughout greenbelts and across the countryside. It is the development of new homes that, in normal circumstances, tends to be resisted. However, in this instance and given the site-specific characteristics, and bearing in mind that each planning application should be judged on its own merits, we consider that a new high-quality and appropriate residential development can be accommodated on the appeal site.





- 30. Furthermore, policy states that 'housing will normally only be permitted....' And has a description of acceptable circumstances. What we are proposing is not a 'normal' situation. The site presents a unique opportunity for Mr & Mrs Brown to develop a new home at an appropriate location, incorporating contemporary, high quality and environmentally sustainable design into every aspect of the proposed development and on a site that does not exhibit the key characteristics of the Edinburgh Greenbelt nor contribute to its objectives.
- 31. Finally, SES Plan Policy 7 provides for greenfield housing development in order to maintain a five year housing land supply. In truth this is written with larger, potentially more controversial sites in mind, but even for sites much larger than the single house we are proposing, development can be permitted in the green belt if the green belt objectives are not undermined. The proposals at Green Lane will not, in any way, shape or form, underline the objectives of the Edinburgh Green Belt.
- 32. As we have continually stated therefore, the proposal at Green Lane do not comply with the strict interpretation of Local Development policies. However, the quality of the proposals, coupled with the site-specific characteristics, provide ample justification for a departure from this relatively inflexible and arbitrary policy stance.
- 33. We trust that the Local Review Panel is able to see beyond this strict interpretation, and should you feel that the merits of the application warrants the granting of planning permission, this can be granted with appropriate conditions.

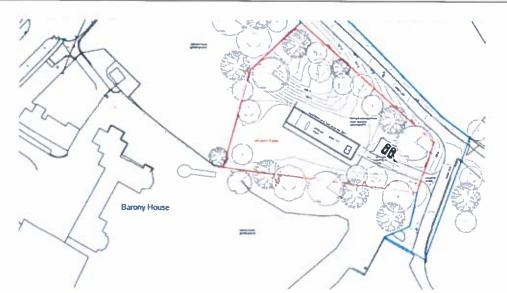
#### Reason 2

The proposed development has potential for overlooking between the proposed house and the garden ground Barony House, to the detriment of the amenity and privacy of the existing and future occupants. The proposal is therefore contrary to policy DEV6 of the adopted Midlothian Local Development Plan 2017.

- 34. The proposals meet many of the relevant criteria of Policy DEV6 including the requirement for a high quality of architecture and good design; good quality materials; and passive energy gain;
- 35. Part 'I' requires adequate spacing between houses to ensure privacy and amenity. Barony House sits in substantial grounds of around 3 acres. The proposed new home sits in a site of .75 acres and would face the southern section of the garden ground and furthest away from the main house. It would not have a significant impact on the privacy or amenity of Barony House.



#### Midlothian Local Review Body - Review Statement Application 19/00610/DPP Proposed Residential Development - Land at Green Lane, Lasswade



- 36. Furthermore if this was a genuine concern, a suggestion could have been made prior to the determination of the application to request a stronger boundary treatment between the two properties (something that could easily be delivered by the applicant); for example, a continuation of the existing laurel hedging would further contain the site while mirroring similar planting within the Barony House Gardens. A continuation of the existing 1.8m double sided fencing could also be an option.
- 37. It is disappointing that despite requests for engagement and feedback, reasons that have been included in the refusal of this application should have been raised and easily mitigated against (or debated/negotiated further).
- 38. As it was, there was no engagement from the case officer whatsoever. The application was refused without any discussion or negotiation about the details of the application, no attempt to agree mitigation where it was deemed necessary.
- 39. The proposals will therefore comply with **Policy DEV6** of the LDP and can easily implement an appropriate scheme of landscaping to supplement an attractive location and allay any concerns about overlooking and loss of privacy and amenity.

#### **Reason 3**

Green Lane is a narrow road with insufficient width to accommodate twoway traffic and no separate pedestrian facilities. There are also restricted sightlines from Green Lane onto Church Road. The additional traffic associated with the proposed development will impact on the safety of the road. The road safety issues are a material consideration that warrant refusal of the application.



#### Proposed Residential Development - Land at Green Lane, Lasswade

- 40. We have provided a short report by consultants *Transport Planning* to specifically address this reason for refusal. In essence, Green Lane is a very quiet lane. The continued use of an existing access into the appeal site will have no impact on road safety or capacity. This is an established right of access and there will be no net-detriment to the existing situation.
- 41. The applicant owns Green Lane along the entire length from the Nursing Home boundary to Church Road. Indeed, the application site and Green lane have been owned together for over 250 years and all rights of access very well established.
- 42. The site already has an existing access to it to allow access to this area of the garden for maintenance or as an additional access to the rear of the property. Given that the proposal is for a single dwelling, there will be no net-increase in usage.
- 43. The *Transport Planning* report highlights that the road encourages and demands cautious driving behaviour and that visibility at the junction with Church Road is such that drivers entering Church Road from Green Lane will be aware of when it is safe to do so, whilst those driving along Church Road, a designated 20 mph road, (in either direction) will be aware of the junction.
- 44. A review of recorded road accident statistics on the Crashmap website shows no reportable accidents have occurred in and around this junction over the entire 20-year period that the data is available for.
- 45. In addition and again something that could have been explored during the determination of the application is that fact that the appellant has the ability to create a formal passing place along Green Lane (whereas at present these passing places are provided either by existing driveways or areas of verge that allow vehicles to pull to the side).
- 46. Our professional advice is that, given that the road only serves 6 properties beyond the proposed access to the appeal site, formal passing places are not necessary, but it could be provided therefore improving the existing situation as well as responding to a concern (perceived in our professional opinion) relating to the application. Pre-determination engagement would have clarified this point.
- 47. The applicant and agent were more than willing to enter into discussions to address any areas of concern. As we have noted above, they can all be mitigated if necessary. However, the fundamental issue with regards to access is that **Reason for Refusal 3 is not competent**. The site not only has an existing access but is in the same ownership as Green Lane and has enjoyed unfettered access for over 250 years. Nothing will change (other than it will be formalised and made safer/more obvious) whilst infrequent personal use could conceivably be less than at present.



Midlothian Local Review Body - Review Statement Application 19/00610/DPP Proposed Residential Development - Land at Green Lane, Lasswade

#### Precedent

48. We contend that development at Green Lane would present a positive precedent, and represent an example of how high-quality, appropriate development can be achieved on a site that does not fulfil the role of or contribute to wider green belt objectives. It does not create an 'open season' mentality as each site will have its own set of characteristics. Some may warrant further opportunities for small-scale high quality development, most will not.

#### Summary

- 49. This appeal follows the refusal of application for planning permission (19/00610/DPP) for the erection of a new house on land at Green lane, Lasswade. The proposals are for a small-scale, sustainable, appropriate, high-quality residential development. The development of the appeal site would create a highly attractive and sustainable new home for Mr and Mrs Brown.
- 50. The development will be limited to one single-storey dwelling, built into and influenced by the natural topography of the land, with the building being readily integrated into the site rendering the proposed house almost invisible from outwith the site. It is also proposed to incorporate up-to-date best practice sustainable construction characteristics such as passive solar heat, exceeding statutory thermal performance targets (aiming for an optional upper level of Silver standard ((as a minimum)) as defined in clauses 7.1.4 7.1.6 of The Building (Scotland) Regulations 2019), and therefore going beyond the requirements of current building regulations.
- 51. The planning officer's report states that the layout and design of the proposed house are all appropriate and that the development would have no detrimental impact on the Conservation Area or neighbouring listed property (Barony House).
- 52. The key determining factor is the strict implementation of planning policy, chiefly the implications of the site's location within the Edinburgh Green Belt as well as unwarranted concerns over overlooking and access/road safety.
- 53. We have never tried to argue that the site complies with the stipulations of relevant planning policy but that the development of this site presents a location-specific and unique opportunity.
- 54. Whilst not conforming to the principles of Policy ENV1, the proposals do present an appropriate response to the site's characteristics, is of an appropriate size and scale and bring into question the appropriateness of a green belt designation in relation to the appeal site.
- 55. The site will not have any impact on the wider objectives of the Edinburgh Greenbelt, will see the development of a high-quality environmentally friendly and attractive new home on this existing anomalous site in the greenbelt.



- 56. The appeal site does not display the key characteristics of a site covered by a green belt and countryside designation.
- 57. Concerns over the privacy and amenity with regards to the neighbouring Barony House have also been cited as a reason for refusal. We believe that the orientation of the proposed new building coupled with the existing boundary treatments more than alleviate these concerns, but regardless, additional planting could have been considered if this concern had been raised during the determination period. This is not a credible reason for refusal as there was an easy solution to mitigate the concern.
- 58. The third reason for refusal confirmed concerns over the safe access to the site. The site benefits from an existing established right of access and there will be no change in terms of the potential use of the access (although it will be made safer by creating improved sight lines). Again, this is not a credible reason for refusal, and this could have been clarified had there been an element of post-submission engagement. Transport consultants have confirmed that there would be no unacceptable impact on the safety or capacity of Green Lane or Church Road.
- 59. No reportable accidents have occurred in and around this junction over the entire 20-year period that the data is available for.
- 60. The site represents an effective development site (in the terms set out in PAN 2/2010) with a single owner promoting development for their own use. There are no insurmountable constraints and the development would be entirely appropriate to its setting.
- 61. We contend throughout this submission that, given the circumstances of the site, this proposal represents the justification for a wholly acceptable departure from local development plan policy with regards to development in the green belt. It is important to remember that housing per se is not a non-conforming use in the Green Belt there are homes all over the green belt and that this site does not help to achieve the objectives of the Edinburgh Green belt. Its development would have no impact on the Green Belt.
- 62. When determining a recent and nearby appeal at School Brae (February 2018), the LRB Panel concluded that "The proposed dwelling by means of its siting, form, design and materials fits into the landscape and is not detrimental to the green belt, special landscape area or conservation area and as such does not undermine the spirit of those development plan policies designed to protect the local landscape and green belt".
- 63. We drew a similar conclusion when preparing the application at Green Lane in seeking to justify the proposals as an exception to planning policy. In lodging this appeal before you, we ask that in reviewing the facts of the application, you reach the same conclusion and grant planning permission for this new home at Green Lane.



# Neville & Maggie Brown

# **PLANNING & DESIGN STATEMENT**

## PLANNING APPLICATION FOR NEW HOME



Land at GREEN LANE, KEVOCK LASSWADE

# June 2019

# apt planning & development

6 High Street East Linton East Lothian EH40 3AB

01620 870 371 tony@apt-plandevelop.co.uk



. . .

# **CONTENTS**

## 1. Introduction.

- 2. Planning Policy Background
- 3. The Site.
- 4. Site Access.
- 5. Design Proposal
- 6. Positive Local Impact.
- 7. Precedent.
- 8. Summary





#### 1. Introduction

- 1.1. On behalf of our clients, Neville & Maggie Brown, the application site owners, APT Planning & Development ltd. is delighted to submit this application for planning permission to build a single home on land at Green Lane, Kevock, Lasswade.
- 1.2. This proposal is thoughtfully designed in a contemporary style. Both client and architect are passionate about sustainable architecture with the project committed to innovative design, renewable technologies and a high construction quality.
- 1.3. Having previously occupied and fully restored the then partially derelict nearby Barony House, Mr. and Mrs. Brown intend to occupy the new house themselves, returning to the area and hoping to further contribute to the local community and economy.
- 1.4. The restoration of Barony House was a significant project restoring what was a rapidly deteriorating Grade 'A' listed building, missing approximately one third of its roof. Mr and Mrs Brown rethatched the roof in 'Tay Reed' and adopted conservation best practice in the restoration (and overseen by specialist heritage consultants, Simpson & Brown). They also fully restored the B Listed Lodge House which had been the subject of a Closing Order.
- 1.5. In short, this is a very personal project for them as they seek to retire to Kevock.

#### 2. Planning Policy Background

- 2.1. The relevant development plan for the site at Green Lane consists of the South East Edinburgh Strategic Development Plan (2013) and the 2017 Midlothian Local Development Plan. The LDP represents the up-to-date thinking and settled view of the Council and forms the basis of our policy assessment.
- 2.2. A number of designations cover the application site. The site is in the Lasswade and Kevock Conservation Area (Policy ENV19), is a Special Landscape Area (Policy ENV6) and is identified as being part of the Edinburgh Green Belt (Policy ENV1).
- 2.3. The site at Green Lane does not perform the role as defined for the Edinburgh Green Belt and in the context of the site and the surrounding area, it is a nuanced designation. However due to the small scale of this proposal, it can be assessed locally through the development management process. Every application must be determined on its individual merits and in this instance the green belt designation need not, in itself, preclude development.
- 2.4. The LDP introduces a Vision for Midlothian alongside a set of Strategic Objectives. These encourage high quality and integrated development at appropriate locations whilst protecting Midlothian's natural and built heritage. In many ways this commentary aptly summarises the gist of the relevant planning policies.



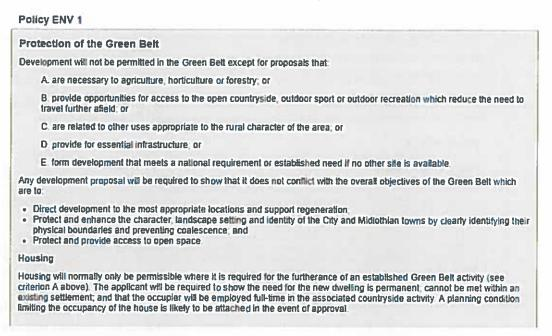


- 2.5. Mr & Mrs Brown are local residents (of over 20 years standing) and are proposing a home that they will occupy. They would never propose something that could be considered detrimental to the area that would detract from the built or natural environment. Their sensitive restoration of Barony House and Lodge House demonstrate this commitment.
- 2.6. As assessed elsewhere in this Planning & Design Statement, the proposed building is designed specifically to take into account the unique characteristics of the site, introducing a modern building into the neighbourhood whilst utilising high quality and appropriate materials and colours.
- 2.7. The applicant sees the proposal as being an asset to the area in terms of showcasing appropriate and attractive design within the constraints of a green belt location, conservation area and special landscape area designations.
- 2.8. Furthermore, Mr & Mrs Brown are proposing to build a home that is as energy efficient as possible, again meeting many of the Councils aspirations for new build homes. It is intended that the house will not require any additional heating other than that from the combination of solar panels and high levels of insulation. They will employ rigorous standards of energy efficiency reducing the building's ecological footprint and resulting in an ultra-low energy building that requires little energy for space heating or cooling.
- 2.9. It is intended to be a self-build project utilising local suppliers and trades, benefiting the local economy and minimising travel distances for workers.
- 2.10. Policy ENV1 Protection of the Green Belt as mentioned above, we contend that the site does not represent a credible Green Belt location. It is important to stress that this designation does not preclude development, but does increase scrutiny when considering the appropriateness of development at Green Belt locations.
- 2.11. The site plays no role in the wider setting of Edinburgh, the overriding purpose of the Green Belt. The site is a privately owned area of former garden ground offering no public access to the countryside.
- 2.12. The site is in a predominantly residential area with a mix of modern and traditional homes in the immediate area. The application site used to form part of the more extensive grounds of Barony House situated to the west but along with other parcel of associated land, is now under separate ownership.
- 2.13. The site forms part of the north-western edge of Lasswade, within Kevock and sits in a residential area displaying a varied pattern of development of mainly detached and in many circumstances, substantial villa properties. There is also the large Barchester Nursing Home which sits in the heart of Kevock.





- 2.14. The site does not provide any sort of link to the open countryside, nor does it in any way help define the settlement of Lasswade (or Kevock). It is close to the north-western edge of the settlement which takes on a more dispersed character along Church Road but properties to the north, north-west and west provide the physical and visual edge to the settlement as well as the A768.
- 2.15. There is no risk of coalescence should this site be developed.



- 2.16. In terms of the specifics of Policy ENV1, these proposals cannot accord. However, under the sub heading 'Housing' the text states that 'Housing will only <u>normally</u> be permissible...'. This therefore clearly does not represent a blanket ban on housing development that does not meet the criteria set out in ENV1 and we would ask that Midlothian Council assesses the site specific nature of the proposals against the character of the green belt in this location and the appropriateness of the high-quality development of a single home at this location.
- 2.17. Our argument is that at this specific location, the development of a high-quality new home, designed appropriately, would be a wholly justifiable and acceptable.
- 2.18. Planning is not supposed to set precedent, but even if this were the case, we would accept that a positive precedent would be set and that a site with a set of identical (or very similar) circumstance, would also be a reasonable development site for the right proposal at the right location.
- 2.19. Policy ENV6 Special Landscape Areas we are confident that the proposals accord with the provisions of policy ENV6 in that the building would be of a high standard of siting and design and that there will be no adverse impact on the special landscape qualities of the area (which are limited at this location).





#### Policy ENV 6

Special Landscape Areas

Development proposals affecting Special Landscape Areas will only be permitted where they incorporate high standards of siting and design and where they will not have an unacceptable impact on the special landscape qualities of the area.

- 2.20. The site of the proposed new home has minimal visual impact with extremely limited visibility from outwith the site.
- 2.21. Policy ENV19 Conservation Areas we are confident that the location, scale and design of the proposed new home will not have any detrimental impact on the character or appearance of the conservation area (either in the immediate area or as whole). The new home would be sited in a residential area complementing surrounding uses (of mixed vintage, style and scale) whilst having no long-ranging impact on the Lasswade and Kevock Conservation Area.

#### Policy ENV 19

#### Conservation Areas

Within or adjacent to a Conservation Area, development will not be permitted which would have any adverse effect on its character and appearance. In assessing proposals, regard will be had to any relevant Conservation Area Character Appraisal.

New buildings, extensions and alterations

In the selection of site, scale, choice of materials and design, new buildings, and extensions and alterations to existing buildings, must preserve or enhance the character and appearance of the Conservation Area. Materials appropriate to the locality or structure affected, will be used in new building, extensions or alterations. Care in the design of replacement windows and doors will be required on the public frontage of buildings.

- 2.22. We believe that we have designed a wholly appropriate new home for the site but would be willing to discuss specific elements with Council officials as appropriate (colours, materials, design features etc.).
- 2.23. The house will be virtually invisible from outwith the site both because of the single-storey site-specific design but also due to the existing site levels, our response to this and the boundary treatment/tree cover. We have no wish to hide the development, but in promoting a site-specific design response to the site characteristics, the solution also ensures limited visual impact beyond the site boundary.
- 2.24. Other policies throughout the LDP including *Policy STRAT2 Windfall Housing Sites* have been considered. The application site is not within the Lasswade Settlement boundary although it is arguable that the site is clearly part of the wider settlement of Lasswade.
- 2.25. The proposals accord with each the five criteria of Policy STRAT2.
- 2.26. Moreover, in the eighteenth century, Barony House was known as Lasswade Cottage and was one of the first known houses in Lasswade. The Kevock area represents the earliest known area of Lasswade.





#### Policy STRAT 2

#### Windfall Housing Sites

Within the built-up areas, housing development on non-allocated sites, including the reuse of buildings and redevelopment of brownfield land, will be permitted provided that:

- A. it does not lead to the loss or damage of valuable public or private open space;
- B. it does not conflict with the established land use of the area;
- C it has regard to the character of the area in terms of scale, form, design and materials;
- D. It meets traffic and parking requirements; and
- E. it accords with other relevant policies and proposals, including policies IMP1, IMP2, DEV3, DEV5 DEV10.
- 2.27. Policy DEV5 and DEV6 look at sustainability and design/layout. As covered above, the intention is to make the proposed house as energy efficient as possible and in response to the criteria of DEV5 and DEV6.
- 2.28. Similarly, the key characteristics of layout and design (aspect, slope, passive energy gain, materials etc.) have been integral to the design process. This process can evolve further, but we believe that the proposed design and layout is an appropriate, attractive and high-quality response to the characteristics of the application site.
- 2.29. We are not trying to justify proposals to build at Green Lane as being in accordance with Green Belt Policy. However we are of the opinion that the site does not fulfil the role of a green belt site, that the proposals represent an appropriate development at this location and that whilst this type of development is not normally permitted at Green Belt locations, this represents an instance where development can be permitted without undermining the ethos of the Green Belt policy. The proposals would represent a credible exception.
- 2.30. Therefore the application of the green belt policy, which by its very nature must try and capture a wide range of scenarios, is not as relevant to the determination of this application as might first appear and that the site specific characteristics of the proposal reflect a different context to that covered by Policy ENV1.

#### 3. The Site

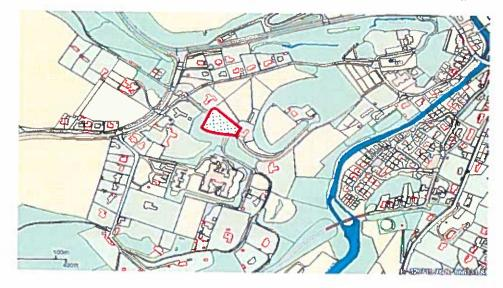
- 3.1. As previously outlined, the proposed site is outwith the Lasswade settlement boundary but within what is the north-western edge of the town. It is within the Lasswade and Kevock Conservation Area. The site is not in open countryside but rather part of a distinguishable settlement and wider residential area. There are many nearby homes, of varying ages and styles from Georgian to contemporary, all outwith the settlement boundary. The site is surrounded by residential properties and their grounds including Barony House to the north-west and Dunesk House to the south-east.
- **3.2.** It is also worth highlighting the presence of Barchester and Drummond Nursing Home, a large modern building in the heart of the Conservation Area and the most visually prominent building in the vicinity. It is clear that new development, even of that scale can be accommodated in this conservation area/green belt/SPA location.







- 3.3. Appropriate development of this site will have no detrimental impact on any surrounding properties and safe and appropriate access can be achieved from the south-east. The proposed new home will be a positive and interesting addition to the site and surrounding area.
- 3.4. The broader area is an eclectic mix of housing: modern, traditional, substantial and modest. More locally the area is low density occupied in large part by relatively substantial properties within extensive landscaped settings.
- **3.5.** The proposed house is very much in keeping with the characteristics of the area as there is ample ground for a new house on the site, the footprint occupying only 5% of the three-quarter acre plot. The scale of the house comfortable fits into the site and the wider context.



3.6. The proposal accords with general advice and policy on conservation areas and special landscape areas and accords with relevant design related policies.





### 4. Site Access

4.1. Safe vehicular access to the proposed site via Green Lane will be achieved along the south-east boundary to the site. This is a private road, serving six other properties beyond the application site (and only Coppertop, Dunesk Lodge and Dunesk House on the stretch from Church Road) with predictably very low traffic volumes. Green Lane remains in the ownership of the applicant, from Church Road to beyond the application site.

### 5. Design Proposal

- 5.1. The proposal is for a bespoke, innovative and energy efficient two-bedroom new home in a contemporary and sensitive style. The choice of materials; primarily green sedum roof, timber cladding coupled with the single storey height reduce the physical impact the house, rendering it almost invisible from outwith the site.
- 5.2. The project architects, Brown + Brown Architects, are an award winning design-led architecture practice, based in Aberdeen and Inverness, with a passion for materials, detail and craftsmanship.
- 5.3. They have a proven track record of expertise in the design and delivery of contemporary buildings. This includes sensitive locations, such as within the curtilage of listed buildings, in conservation areas designated as outstanding, and in areas of exceptional rural beauty.
- 5.4. Brown + Brown's expertise was recognised by The Cairngorms National Park in 2016 when they were awarded both Best New House, and Best Building Overall accolade. Their work has been published internationally, appearing in magazines as far afield as South Africa, Italy, Germany and the U.K., and we are consistently ranked among the top architecture practices in Scotland.
- 5.5. The building's low profile is designed to sit into the natural characteristics of the site in particular nestling into the rising landform with only a very limited north/north-east elevation visible. Primarily, the house responds to its immediate site-specific context.



5.6. Design features such as the sedum roof will blend into the surrounding garden ground (especially to the north), are driven as much by site characteristics as sustainable good sense whereby the building will be low impact on both landscape and resources. Similarly the flat roof maintains a low building profile.



- 5.7. The new house at Green Lane has been designed to sit quietly within the landscape. Nestling against the slope (drawn from the existing topography of the site), the house has a shallow linear form, which enables it to retain a significant area of garden ground, in addition to maximising the distance to the boundary with the gardens of Barony House.
- 5.8. The massing of the proposed house has been designed in such a way as to render passing motorists, pedestrians, or indeed occupants of surrounding dwellings, unaware of its existence. The inspiration for the concept behind the house is one of a quiet pavilion sitting within a secret garden setting.
- 5.9. The proposed materials palette is drawn from the natural surroundings, with the primary materials being a green roof, and large area of sustainably sourced untreated timber cladding, which will weather to a silvery grey. Large areas of glazing are proposed, in order to allow the house to be heated primarily by passive means, and the position of these have been carefully considered so as to maintain the existing privacy and amenity of the garden ground of Barony House (with which the site shared a mature planted boundary).
- 5.10. Scottish Planning Policy (SPP) supports sustainable development and encourages a design-led approach. We have no doubt that the proposal at Green Lane can also meet the six qualities of a successful place (though clearly on a small scale).
  - 1. The modern, innovate design will be distinctive;
  - It will create a safe and pleasant environment, having a south-south-westerly aspect and sitting comfortably and subserviently within the site (with a site coverage of around 5%);
  - 3. The design will be visually welcoming, providing an interesting and attractive focus;
  - 4. The new home is simply designed to be adaptable, enabling a number of layout options;
  - 5. The new home will be resource efficient; and
  - 6. Given its location, in close proximity to the centre of Lasswade, it will encourage walking, cycling and efficient use of transport.

## 6. Positive Local Impact

- 6.1. Lasswade village has, in recent years struggled, to compete with its bigger immediate neighbours; Bonnyrigg and Loanhead, for shops, restaurants, schools and other attractions. Without local support, businesses like these will continue move away from the village.
- 6.2. The recently renovated building The Papermill Bar & Brasserie for example sat empty for around 4 years prior to re-development. The last shop in the village closed about 6 years ago. Residential development within walking distance of the village centre, however limited in scale, will cumulatively strengthen the demand for the local services and encourage sustainable economic growth.





- **6.3.** The site benefits from easy access by road as well as pedestrian routes to the centre of Lasswade (Lasswade to Polton footpath) whilst bus services are available on Lasswade Road and Wadingburn Road connecting the site to the wider area.
- 6.4. This proposed small scale development with its focus on localness aims to employ local tradesmen, hire equipment from local companies and source from local suppliers. Larger national contractors will not be attracted to, nor utilized on, this small site. Private investment in this site will boost local spending and job creation when compared to a large commercial site which sources labour and materials on a national scale with profits and spending leaking back out of the local area.

#### 7. Precedent

- 7.1. Within the immediate neighbourhood precedent exists for allowing new build construction within the existing designated green belt area. Kevock already accommodates a range of building ages and styles which contribute to its character in a positive way (and by default, the conservation area, green belt and special landscape area).
- 7.2. This part of Lasswade has not been rigidly preserved but has been allowed to evolve in an organic manner producing the current attractive residential mix ranging from large detached houses to more modest cottages.
- 7.3. Barony House, immediately to the north-west (and to which this site was historically attached) illustrates how buildings in this area have changed and grown over time. The original building dates back to the 18<sup>th</sup> Century, extended in the 1790's, again in 1860 and a further large extension in 1914. A conservatory was later added in the early 2000's by the applicants. By dint of the changes the listing of Barony House (Grade B) could be deemed historic rather than architectural.
- 7.4. Moreover as the commentary below highlights, a much more modern development has been permitted in the grounds of Barony House, immediately to the east of the main house, again clearly demonstrating the evolution of Kevock and this specific part of the settlement.
- 7.5. A recent example of the planning history of the area is provided by the granting of planning permission for the development of a new house, on green belt land at School Brae (17/00672/DPP). This permission was granted following a Local Review Body hearing where it was clear during the debate that the appetite for simple, attractive and contemporary design was critical in setting aside the somewhat contradictory green belt (and other) designation.
- 7.6. The site specific nature of the proposals was at the forefront of the decision taken by the LRB panel and specifically that the design ensured that the proposal was acceptable in the context of the green belt, conservation area and special landscape area.
- 7.7. This application site at Green Lane shares many of the same characteristics in terms of its insignificant contribution to the Edinburgh Green Belt, the site-specific appropriateness of the designation in this particular instance, the ability to preserve and enhance the Conservation Area and the negligible impact on the special landscape area.



- 7.8. We would also contend that this proposal constitutes a far lesser impact on all of these designations, given that it is almost completely hidden from public view, being within a mature and closed setting along a private road. We must stress that with a design of such interest and quality, that we do not in any way want to hide the development, simply that the setting gives it a strong sense of privacy and enclosure.
- 7.9. A further relevant example is Planning Consent 04/00497/FUL which was awarded for the erection of a dwelling house with garage in a contemporary style on the land adjacent to Barony House, Wadingburn Road, Lasswade. This site sits immediately to the north of the application site.
- 7.10. The justifications for giving consent in that case are very much echoed in this current application where a similar level of care and consideration has been applied to create a building which will be a positive addition to both the site and the community. Awarding consent in this case would therefore be consistent with the earlier decision.
- 7.11. A key aspect of this permission was the modern, attractive and sustainable design for what is a far larger and more visually prominent building.
- 7.12. A number of other applications have been granted permission in the vicinity, including a range of substantial extensions, garages and other ancillary buildings, again illustrating the evolving nature of development in the immediate area, and many of not all of which are more visible and therefore impactful on the green belt, conservation area and special landscape area.

## 8. Summary

- 8.1. This application for planning permission is made seeking to secure consent for a single dwelling house, intended for the applicants' own use.
- 8.2. The applicants Mr. and Mrs. Brown have a long history with the area, having previously painstakingly restored Barony House and its associated lodge house. They would very much like to return to Kevock to create a visually interesting and appropriate new home. They are keen to construct their own home making best use of modern energy efficiency technologies to ensure that the new home is energy efficient and appropriate to its immediate and wider setting.
- 8.3. Normally, given the green belt location, planning policy would not support this application, but we contend that the site-specific and development-specific characteristics of this proposal warrant a more flexible approach with regards to specific Green Belt related policy (ENV1).
- 8.4. The proposal would be an appropriate, attractive and high-quality response to this south/southeast facing site. It would enhance the character of the immediate area, whilst not having any wider impacts on the conservation area or special landscape area.
- 8.5. The site does not display the characteristics of a green belt site, namely to help define Edinburgh's landscape setting, allow greater public access to the countryside, preventing coalescence whilst helping define the individual settlements of the area. The site does not achieve or contribute to any of these objectives.





- 8.6. Recent planning history (most notably at School Brae) has illustrated Midlothian's appetite for contemporary and appropriate architecture, unique and specific to the individual characteristics of the site.
- 8.7. We are in no doubt that these proposals provide an excellent example of a new home built to fit seamlessly into its surroundings, respecting the site characteristics and those of the wider Kervock and Lasswade area.



Tony Thomas APT Planning and Development 6 High Street East Linton East Lothian EH40 3AB

> Our Ref: TP661-001 Your Ref: Date: 25 October 2019

Dear Tony

Potential Residential Development, Green Lane, Kevock, Lasswade Planning Reference: 19/00610/DPP

We are writing in respect of the above application and set out below our review of the traffic and transport related aspects of the proposed single house development. This review was commissioned in response to the refusal notice issued in respect of the development and specifically reason for refusal number 3 which states:

"Green Lane is a narrow road with insufficient width to accommodate two-way traffic and no separate pedestrian facilities. There are also restricted sightlines from Green Lane onto Church Road. The additional traffic associated with the proposed development will impact on the safety of the road. The road safety issues are a material consideration that warrant refusal of the application."

In preparing this review we have undertaken a review of the proposed site plans, submitted information, decision notice and undertaken a site visit and set out our findings below.

#### **Development Proposals**

It is our understanding from the information provided that that the proposal is for the potential development of a single dwelling within what was formerly the garden ground of Barony House.

The application site and Green Lane are in the same ownership and have been owned together for over 250 years

Vehicular access to the existing garden ground has therefore been available from Green Lane and Church Road throughout that time. The main access to Barony House is via Wadingburn Road to the west, however Green Lane and Church Road have historically provided unfettered access to the Gardeners Cottage and Stables (now demolished) as well as for garden maintenance etc. It clear therefore that the proposed development site and the proposed construction of the single dwelling house would result in no additional access to Green Lane nor additional traffic on Church Road as there is a long established right of access. For clarity, neither Barony House nor Orchard House have access rights onto Green Lane as all verges thereto are in the ownership of the applicants.

It is proposed that the access, serving the new property would be constructed onto Green Lane some 15m away from the existing access to the lodge house north of the site, where the road currently turns south

Transport Planning Ltd. Forsyth House, 93 George Street, Edinburgh, EH2 3ES t: 0131 208 1267 m: 07837 563313 www.tranplanworld.co.uk Registered Office: 30 Miller Road, Ayr Registered in Scotland: SC 379909 VAT No. 996 4368 54 past the east end of the development site. A new segregated pedestrian gate would also be provided most likely to the east of the vehicle access point.

#### Layout and Parking

In line with the requirements of the Midlothian Council Parking Standards, the proposed layout includes parking for at least 2 vehicles with provision for a visitor space also able to be accommodate within the site. The architect's layouts clearly show that there is adequate space provided within the curtilage of the site to accommodate this level of provision. Vehicles are able to enter and exit the site in a forward gear.

#### Access

As indicated the access is to be provided via a single 3.5m width gated access some 15m to the south of the existing bend in Green Lane. The access is 3.5m wide and so is able to accommodate access for cars, and other light goods vehicles.

The new access will be created by forming a new connection to the existing road carriageway. The access will be formed such that there is a clear distance of at least 5.5m before reaching any gates and the gates will open inwards.

Church Road is within a 20 mph zone and Green Lane extends from this is as a cul-de sac serving only 9 dwellings accessed from Green Lane (with only 6 dwellings beyond the application site). As such the road in effect operates as a shared surface with pedestrians and traffic all using the road carriageway. The geometry and environment around the site mean that observed traffic speeds are very low. As such, adopting the Designing Streets Stopping Site Distance Guidance that availability of visibility to the right from the proposed access of some 15m, would be appropriate for traffic speeds of 15mph, with sufficient land within the applicants control to shift this farther south, to achieve a visibility of 20m, considered appropriate for 19mph speed environment.

In order to achieve a clear splay, it will be necessary to regrade the existing embankment, located adjacent to the carriageway of Green Lane to ensure a clear line of sight for traffic exiting from the site.

The level of traffic movements associated with a single residential dwelling will be very light, with peak traffic movements of 1 or at most 2 vehicles per hour typical and a handful of movements across the day. As such the access arrangements are considered appropriate for the level of anticipated traffic movements.

#### Wider Road Network

Beyond the site we are aware of the comments within the reasons for refusal which suggest that the existing geometry of Green Lane is not suitable to accommodate two-way traffic and the junction formed with Church Lane is also not appropriate.

As noted above, the applicant owns Green Lane and the application site has benefited from unfettered and unrestricted access both onto Green Lane and from Green Lane onto Church Road for in excess of 250 years, the current proposals do not change this right of access.

Our clients therefore consider that any objections re the access onto to Church Road are not competent as necessary rights are long established.

The above notwithstanding, we provide additional comment as follows.

Green Lane is indeed typically 3.5m in width, suitable for single lane traffic but also presents with regular passing opportunities, at intervisible intervals, mostly at existing driveways, with examples shown below.



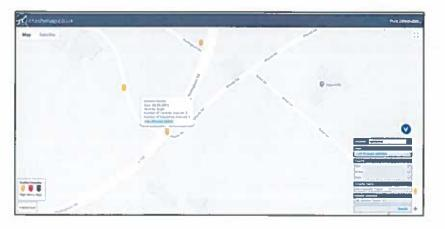
Existing passing points between site and Church Road

In addition to the driveway passing points there are locations where there are naturally wider, level verges which are available to allow two vehicles to safely pass. The applicant owns the entire road including verges between Church Road and the proposed dwellings so is able to provide an additional passing place if required, with a logical position for this being illustrated overleaf.



Existing wide verges where passing could be accommodated

It is also acknowledged that there is restricted visibility at the junction of Green Lane with Church Road which, would not satisfy traditional road design standards but being located within a 20 mph zone where low vehicle speeds are already observed, in the spirit of Designing Streets this would actually contribute to reinforcing the low speed traffic environment. Vehicle drivers are able to see along Church Road a sufficient distance when at the end of Green Lane to allow them to safely exit onto Church Road. A review of recorded road accident statistics on the Crashmap website shows no reportable accidents have occurred in and around this junction over the entire 20 year period that the data is available for. The only accident on the immediate area in the last 5 years has been a slight accident at the junction of Church Road with Wadingburn Road, which does note suggest any specific road safety issue in the area, with the Crashmap extract shown below.



Again, all of the above needs to be considered in the context that the proposed dwelling has an established access and that the development would be unlikely to result in a discernible change in traffic on the adjacent network.

The lack of pedestrian provision on the road network is reflective of the semi-rural nature of the area around the site. The roads in effect function as a shared surface with the 20 mph reinforcing this. There is little specific guidance in relation to the traffic flows which are appropriate for 'shared surface' function with 'Designing Streets' focussing on managing the speed environment and making a sense of place, whilst being pedestrian friendly. Similarly, the National Roads Development Guide also comments on the design and layout of 'shared spaces' indicating they are suitable for low traffic volume, low speed environments but stopping short of providing capacities. Interestingly the 'Manual for Streets' (guidance covering England and Wales) identifies that shared surface areas share most successfully in areas with a peak hourly flow of less than 100 vehicles per hour (vph). The development is expected to add at most 1-2 movements per hour to Green Lane which coupled with the existing traffic is unlikely to result in flows anywhere close to the suggested limit.

#### Conclusion

Having reviewed the proposed site layout and available information we are satisfied that the parking and access arrangements for the proposed development are appropriate. The proposed access arrangements are considered appropriate for the anticipated level of traffic and suitable visibility is available for vehicles exiting the site with appropriate turning facilities provided to allow vehicles to enter and exit the site in a forward gear.

The potential impacts of traffic associated with the development are minimal, being no more than 1 or 2 vehicles per hour, and critically the development has an existing right of access onto Green Lane and Church Road and therefore no discernable change in traffic is expected to occur.

As a result we would contend that the identified reason for refusal number 3 relating to the development is not correct as there are no traffic or road safety issues that arise from the proposals.

We trust that you find the above and attached to be self explanatory. Should you have any queries or require any further information or clarification on any aspect of our review then please do not hesitate to contact the undersigned.

Yours sincerely



Kenny Fearnside Development Associate for Transport Planning Ltd



Peter Arnsdorf Planning Manager Midlothian Council Fairfield House 8 Lothian Road Dalkeith EH22 3ZN

 t
 01620 870 371

 m
 07747 780 852

 e
 tony@apt-plandevelop co.uk

 w
 www.apt-plandevelop co.uk

 J
 @aptplandevelop

6 High Street, East Linton East Lothian EH40 3AB

January 24<sup>th</sup> 2020

Dear Mr Arnsdorf,

#### LRB Appeal - Application 19/00610/DPP - Erection of dwellinghouse, Green Lane, Lasswade

With regards to the forthcoming LRB appeal hearing, your email of 8<sup>th</sup> January 2020 and a number of letters and emails received by Midlothian Council with regards to this appeal, please find below some further comment in support of this appeal.

- None of the letters raise any new issues with regards to the application;
- Many letters make unsubstantiated and subjective comments that have not been verified and therefore should properly be disregarded;
- We must also dispel any comments regarding the origin of letters of support this is irrelevant, the local authority only considers planning matters, and also throws up the important counter point that those people closest to the site have a 'not in my back yard' agenda undermining the credibility of their own comments;.
- We have kept our analysis strictly to the merits of the proposal with regards to the layout, design and location and continue to contend that this is an appropriate site for the proposed development.

It is important therefore to retain a clear focus on the facts of the application;

- 1. The application is for a modest, single storey, 2-bedroom home carefully design to fit into the specific landscape and topography of the site. It is designed to be eco-friendly in the widest sense and is highly respectful of its surroundings;
- 2. As the report of handling unambiguously states, the Council accepts that the application represents an excellent, site specific design and that the proposed new home would not have a detrimental impact on the character or setting on the Conservation Area or the listed Barony House;



3. Some concern has been raised over minor overlooking of parts of the garden of Barony House. As the photograph below shows, the boundary treatment is more than sufficient though we acknowledge that this is different in the winter months, although by its very nature, it is less likely that either party will be utilising the garden areas in these colder and darker times of the year. This can easily be mitigated by further boundary planting which can be controlled by a condition of planning if deemed necessary;



- 4. The immediate area around the application site and Kevock has evolved and experienced change over the years with a number of infill developments (new homes or garages/ancillary buildings) as well as more substantial developments such as The Drummond Grange Care Home. This proposal has been designed specifically to minimise any impact on the surrounding area and will be virtually unseen from the wider area.
- 5. Critical comments have been made about other developments in the area. This is not relevant to the consideration of this appeal and each of these developments has been approved in some shape or form by Midlothian Council. Over the years, the Council has permitted a pattern of infill development in the Kevock area.
- 6. In responding to some of the points raised, we must consider the application in the context of the site as it is now, not how it might have been;
  - i. the application does not propose the removal of even a single tree or any hedgerows
  - ii. there is nothing in the application which would have a significant adverse impact on flora and fauna of the area.



- 7. There is no road safety or capacity issues as a result of the very modest development proposed.
- 8. Much is made of the character of Green Lane and its ability to accommodate the traffic generated by this one house. We have provided a report from an independent traffic specialist that strongly disputes this from a capacity and safety perspective.
- 9. The addition of one additional house on Green Lane will have a negligible impact on traffic flow and comfortably within the average daily variation of use of the lane.
- 10. The appellant owns Green Lane and is happy to make changes as deemed necessary (provision of passing places etc.), although given the low usage of the lane, this is not necessarily required;
- 11. No additional rights of way or access are being sought
- 12. There is no record of any traffic accidents on Green Lane or in the vicinity of the Green Lane/Church Road Junction
- 13. An independent traffic consultant concludes '... the identified reason for refusal number 3 relating to the development is not correct as there are no traffic or road safety issues that arise from the proposals'
- 14. The Planning Authority accepts that ...Although the road network in the area does not at present meet current road safety standards, it appears to be operating satisfactorily at present....'
- 15. In numerous applications in close vicinity to the appeal site, Midlothian Council have accepted that in the circumstances of a single dwelling house with access via a technically sub-optimal junction or substandard roads, the increased traffic levels would be minor and have no material impact on the road safety and capacity issue and hence no objections have been raised;

We therefore maintain our position with regards to the three reasons for refusal given when the application was refused via delegated powers in December. We believe that this represents a credible and high-quality approach to the development of this site at Green Lane to the extent that it warrants a flexible approach to the implementation of green belt policy in this specific circumstance. We strongly dispute the reasons for refusal with regards to Policy DEV6 and road safety.



I look forward to hearing from you in due course and seeing you at the Local Review Body hearing on February 18<sup>th</sup> 2020.

With kindest regards

Yours sincerely



Tony Thomas Director

# Appendix C

## MIDLOTHIAN COUNCIL

# DEVELOPMENT MANAGEMENT PLANNING APPLICATION DELEGATED WORKSHEET:

### Planning Application Reference: 19/00610/DPP

Site Address: Land South East of Orchard House, Green Lane, Lasswade.

**Site Description:** The application site comprises a cleared area of woodland within the Lasswade and Kevock Conservation Area. The ground levels are higher along the northeastern part of the site, lowering to the south. There are trees within and outwith the site to the southwest. There is a recently constructed house to the northwest (Orchard House), a house to the north (Coppertop) and the garden for Barony House to the south. There is woodland to the south and east and grassed land to the northeast. There is a nursing home further south. There are a variety of housetypes in the area, traditional and contemporary, single storey and two storeys.

Proposed Development: Erection of dwellinghouse and associated works.

**Proposed Development Details:** It is proposed to change the ground levels within the site and erect a house. This is to be constructed partially within the altered ground levels, with the majority of the rear elevation built into the newly formed ground projecting 0.8 metres from the ground level. The side and front elevations will be fully visible. The house is 28 metres long and 6.7 metres deep, dug into the higher ground. The main house is 3.4 metres high, with the porch 2.7 metres high. There is a covered external terrace to the side of the house.

The house is single storey contemporary design with a flat sedum roof. The walls are glazed and timber clad, with the porch metal standing seam clad. The window and door frames are to be aluminium clad. The rear elevation incorporates small windows. The retaining wall is to be concrete.

Two parking spaces are proposed by the new vehicular access, though it is not clear the ground levels these sit at. The house will connect to the public water supply and drainage network.

A design and access statement has been submitted providing the rationale for the proposal.

Background (Previous Applications, Supporting Documents, Development Briefs):

Application site

18/00335/WTT

Felling and pruning of trees within the Lasswade and Kevock conservation area. Permitted. The trees to be felled either have structural issues or posed a threat to property or the road, showing signs of die-back or being self-seeded suppressed specimens due to their location under canopy trees.

Application site and land to the north and east

17/00171/WTT Felling and pruning of trees within the Lasswade and Kevock conservation area. Consent with conditions - the felling and replanting works are necessary to ensure the safety of site users and the users of Green Lane and the restoration of this area of woodland to promote its long term health.

17/00137/WTT Felling of trees within the Lasswade and Kevock conservation area. Consent with conditions - trees felled due to health and safety risks. This was a programme of woodland management works supported by a woodland management schedule.

#### Part application site and land to west

16/00273/WTT Felling of trees within the Lasswade and Kevock conservation area. Consent with conditions.

## Land south of site

15/00858/WTT Pruning of trees within the Lasswade and Kevock Conservation Area. Permitted – the pruning removed two limbs overhanging Green Lane removed, which had potential to damage by passing vehicles and removing them will help safeguard the tree.

## Orchard House (to the northwest)

17/00557/DPP Erection of shed. Consent with conditions.

17/00274/DPP Erection of dwellinghouse (amendment to design approved by planning permission 07/00236/FUL and 04/00497/FUL). Consent with conditions. 07/00236/FUL Erection of dwellinghouse (amendment to planning consent 04/00497/FUL). Consent with conditions.

04/00497/FUL Erection of one dwellinghouse with garage and driveway. Consent with conditions.

The original 2004 application was recommended for refusal. The grounds for refusal were as follows:

- The proposed development is outwith the built-up area, in a location where residential development is resisted unless essential for the furtherance of a recognised rural activity. No justification accompanies the proposal. It consequently does not accord with Policy RP1 – Protection of the Countryside of the Midlothian Local Plan and Policy ENV3 – Development in the Countryside, of the Edinburgh and the Lothians Structure Plan 2015.
- 2. The proposed house is to be erected within a short distance of Barony Cottage and Barony House. The design, form and materials of the new house combined with its location will adversely detract from the setting of the listed building which is presently framed by trees to the north and south. Its contrasting design will distract attention from the listed buildings within their setting, contrary to the recommendation of the Memorandum of Guidance on Listed Buildings and Conservation Areas. For this reason the proposal would also not accord with Policies ENV1 C of the Edinburgh and Lothians Structure Plan 2015 and RP21 of the Midlothian Local Plan which protect the settings to listed buildings.
- 3. The felling of trees and the erection of a building in this location would introduce a noticeable change in the character of this boundary to the conservation area, materially increasing the apparent density of development in this location. If approved the proposal would be likely to encourage further

sub-division of large feus within the Kevock area, the cumulative effect of which would be to harm the character of the Conservation Area.

The application was called in for consideration by the Planning Committee, where the members considered that the innovative design and sympathetic siting of the development were grounds to support the proposal. The Committee was mindful of the decision creating a precedent for development in the area but considered that the design and siting were important mitigating circumstances in respect of the particular application. The proposal was granted consent. The subsequent applications have amended the design while retaining the contemporary character and finish materials and retaining the approved siting.

## Barony House (to south)

06/00428/LBC Erection of double garage, extension to Barony House, erection of free standing garage and external and internal alterations. Consent with conditions. 06/00427/FUL Extension to Barony House to form double garage and erection of free standing garage. Consent with conditions.

#### Coppertop (to the north)

17/00782/DPP Erection of dwellinghouse and detached garage; formation of access and associated works. Refused – It has not been demonstrated that the house is required for the furtherance of an established Green Belt activity and so the proposal is contrary to policy ENV1 of the MLDP 2017; and Church Road is a narrow road with insufficient width to accommodate two-way traffic and no separate pedestrian facilities. The additional traffic associated with the proposed development will impact on the safety of the road.

## **Dunesk Lodge**

13/00886/WTT Felling and pruning of trees in Lasswade and Kevock Conservation Area. Permitted – one trees felled in the interest of safety; one suppressed by adjacent mature trees and growing at an angle towards the house. This had no longterm future and felling it will allow more room for the adjacent trees to develop; the other two trees were to be pruned. Replacement planting was requested.

#### Green Lane (to the north and east of the site)

18/00691/WTT Pruning of trees within Lasswade and Kevock conservation area. Consent with conditions - works would allow the trees to be retained whilst allowing clearance for emergency services access. A further tree may require removal owing to a pronounced lean into the carriageway should a crown lift not prove sufficient.

#### Land to the east

18/00317/WTT Felling of trees within the Lasswade and Kevock conservation area. Permitted – re-coppicing of trees.

16/00198/WTT Felling of trees within Lasswade and Kevock conservation area. Consent with conditions – re-coppicing two trees. One tree is to be felled which will allow light into the ground and afford more room for the adjacent trees to develop. 15/00211/WTT Felling and pruning of trees within the Lasswade and Kevock Conservation area. Permitted – re-coppicing three trees; felling five trees; and pruning – one is a poor form which is liable to splitting and felling this tree will allow the adjacent tree room. One is a self-seeded tree growing out of a low stone retaining wall and it's removal will prevent further damage to the wall. Felling other trees will allow light into the ground. The trees to be pruned currently overhang the public path as well as the adjacent garden wall.

## **Consultations:**

The **Policy and Road Safety Manager** has concerns regarding another proposed dwelling accessed from Church Road. This road is narrow and has sections which are unable to accommodate two-way traffic flow, there are no separate pedestrian facilities and it is not a route suitable to accommodate additional traffic. Also the unadopted private Green Lane, which serves a number of properties, is narrow and unable to accommodate two-way traffic flow. There are restricted sightlines for drivers emerging onto Church Road. It would not be in the interests of improving road safety to allow developments which would increase traffic levels on these roads.

The Council's **Environmental Health Manager** recommends conditions to ensure ground contamination remediation works are undertaken and the hours of construction are limited to reasonable working times to limit noise in the area.

**Representations:** Thirty-seven representations have been submitted, fourteen supporting, twenty-two objecting and one neutral.

The supporting comments are on the following grounds:

- The house is sympathetic to and will contribute significantly to the architectural interest and diversity of the area and would not adversely impact the landscape;
- The materials mean the house will sit well in the landscape;
- The house will scarcely be visible from the road;
- The house would not adversely affect the conservation area;
- Whilst it is important to maintain the character of areas, it is important for these to have new input;
- The house would sit well into the topography of the site;
- The design is environmentally friendly;
- The erection of a single house would not impact on traffic on Green Lane;
- Any visual impact from the house by the site entrance and to Barony House can be mitigated by planting;
- The loss of trees within the site may be a shock but this will be planted up and effectively hide the house;
- The mature trees separating the site from Barony House will limit visual impact between the two;
- Although in the Green Belt, the area is already developed with a nursing home in the area;
- Green Lane may not be to an adoptable standard but is far from being dangerous;
- The road access concerns raised have been issues for many years, however this is a private road and users are aware of the issues. Introducing highway standards would not be appropriate. A compromise would be to install a passing place between Coppertop and Dunesk Lodge and widen the bend to increase visibility;

- Reconstruction of the road surface after construction would be a standard condition;
- There is policy support from policy RD1 for new dwellinghouses within housing groups and the site forms part of the previous grounds for Barony House which comprises five existing houses;
- If approved, the house should not act as a precedent for future development in the area, but be is a 'one off' design with minimal wider impact;
- Additional signage and mirror provision at Church Road during construction would make sense;
- Barony House was restored as a result of the applicant;
- The site has little significance in the area; and
- The site has easy access to public transport, local schools, shops and GPs.

One supporter has stated that the access splay could be moved further from the corner and made wider, for ease of use.

The objections are on the following grounds:

- The site is within the Green Belt;
- The proposal is contrary to policies ENV1, ENV6, ENV19 and ENV22;
- The justification for the house in the supporting statement is irrelevant in regards provision of public access to the countryside; ignores that the function of the Green Belt is to maintain the balance between the built and natural environment; does not accurately reflect the wording of policy ENV1; and no evidence of compliance has been submitted;
- Swathes of greenbelt are being lost in Midlothian for commercial exploitation and some pockets of unspoilt greenbelt should be left;
- The site is in a conservation zone and protected from development;
- The design of the house is not offensive but does not fit with the area;
- The loss of trees within the site has decimated the area and means the development will have a detrimental visual impact on the lane;
- The loss of woodland appears contrary to protecting the environment;
- There is no clear plan for restoring the trees which have been removed;
- Road safety concerns due to the proposed access is from an opening created on a blind corner which has already resulted in near misses;
- Additional vehicles will exacerbate existing road safety issues;
- Concern at the lack of infrastructure improvements in the area, namely the private single lane road leading onto a public single lane road at a blind junction. The road needs to be improved to cope with weather and excess traffic;
- There are no improvements proposed at the junction of Green Lane and Church Lane, a blind corner;
- The proposal will be detrimental to the many walkers, horse riders and other users of footpaths accessed from Green Lane;
- There was no access into the site until recently with this gradually widening close to the bend;
- The construction works will do significant damage to the lane;
- Concern over road safety during construction;
- Is the access gate at the site allowed?
- If approved, there should be a condition requiring that the road be made good;

- The applicants for the current application were the applicants for the house at Orchard House, refused by planning and approved by Councillors;
- A recent application for a traditional house at Coppertop was refused as the site was in the Green Belt – this plot had direct access onto Church Road and required no tree removal. Approving this application would be at odds with the previous refusal;
- The proposal would be worse than that refused at Coppertop as the access is onto Green Lane which is narrower than Church Lane with additional road safety issues;
- The site is within the grounds of Barony House and comments from Historic Environment Scotland should be sought before any decision is made as the siting of the house is detrimental to the A listed building;
- There is a concern that Barony House be surrounded by ultra modern designs;
- The proposed is an overdevelopment of the historic area, Barony House;
- The site is visible from Barony House and the landscaping mentioned by supporters does not screen the plot;
- Concern that the another application may be submitted for driveway access along the perimeter of Barony House;
- This is the fourth property that the applicant intends to develop on what was the grounds of Barony House;
- The approval of Orchard House detracts from the historic nature of the area, which remained undeveloped for over a decade with conditions which have not been followed through which is a concern for this site;
- The agent for the application is the same as for an application elsewhere on Church Road which was approved for a house in the Green Belt;
- There is a concern that any refusal will be overruled by local Councillors;
- The examples of similar housing in the area the applicant's agent has highlighted were approved against the advice of planning officials and the arguments for these do not apply to the current application;
- Approving the scheme would open up an additional six or seven nearby plots for modern housing, which fundamentally change the vernacular of the area;
- If the quality of the design of the house and surrounding landscaping is the only factor used to determine whether an application is refused or granted the Green Belt will be filled in one development at a time;
- Approving the house as a one off is perplexing and would bring suspicion of favouritism;
- There is no reason why this application should be approved;
- The site is a haven for wildlife, including deer, owls and birds;
- A neighbour has a letter from the Council stating that no development at the site would be permitted in the future as this would be overdevelopment;
- There is a lack of local facilities, including poor broadband;
- A planning obligation should be entered into to increase local infrastructure should permission be granted;
- Concern that a former Council employee has submitted a letter of support stating another house can be built within the old Barony House estate through a loophole in policy. This is a conflict of interest;
- A number of supporters of the application are friends with the applicants. It is not appropriate for people who do not live in Green Lane to have views as the proposal will not affect or disturb them. Consideration should be given to the

opinion of people who live in Green Lane; The majority of comments of support have come from people outwith the area – non-residents will be minimally impacted;

- The suggestion that the house would bring employment to the area is risible;
- The applicants have owned half of Green Lane for many years but not contributed to maintenance; and
- Green Lane is an outstanding example of a Scottish Country lane and the area derives largely from its heavily wooded settings which should not be lost.

One comment which neither object to nor support the application was received. This states that a recent application for a house in the area was refused as this did not comply with policy ENV1 and for road safety issues. This was for a traditional dwelling in a field with an existing access and no tree removal. The letter states that developments in the area have made a nonsense of the Green Belt policy in the area. If the previous application did not comply with policy ENV1 then the current proposal is worse, requiring the loss of trees, poor access with not details to demonstrate that it is in furtherance of an established Green Belt activity. They do not oppose the proposal but state that if this is approved the previous refusal be reopened and approved.

**Relevant Planning Policies:** The relevant policies of the **2017 Midlothian Local Development Plan** are;

**DEV5 Sustainability in New Development** states it will be expected that development proposals have regard to the following principles of sustainability: building in harmony with the site including optimising on orientation and relationships to contours, provision of shelter and utilising natural features; fostering and maintaining biodiversity; treating and conserving water on site in line with best practice and guidance on sustainable urban drainage; addressing sustainable energy in line with other MLDP policies; recycling of construction materials and minimising the use of non-renewable resources; facilitating accessibility and adaptability; providing for waste recycling in accordance with standards which will be set out in guidance on waste separation, collection and recycling requirements for new developments; and incorporating high speed broadband connections and other digital technologies in line with other MLDP policy;

**DEV6 Layout and Design of New Development** states good design and a high quality of architecture will be required in the overall layout of development proposals. This provides guidance on design principles for development, materials, access, passive energy gain, positioning of buildings, open and private amenity space provision and parking;

**DEV7 Landscaping in New Development** states development proposals will be required to be accompanied by a comprehensive scheme of landscaping. This should: complement the existing landscape within and in the vicinity of the site; create landmarks in the development layout and use the landscape to emphasise these; **TRAN5 Electric Vehicle Charging** states that the Council will support and promote the development of a network of vehicle charging stations by requiring provision to be considered as an integral part of any new development or redevelopment proposals; **IT1 Digital Infrastructure** supports the incorporation of high speed broadband connections and other digital technologies into new homes; **ENV1 Protection of the Green Belt** states development will not be permitted in the Green Belt except for proposals that: are necessary to agriculture, horticulture or forestry; or provide opportunities for access to the open countryside, outdoor sport or outdoor recreation which reduce the need to travel further afield; or are related to other uses appropriate to the rural character of the area; or provide for essential infrastructure; or form development that meets a national requirement or established need if no other site is available. Any development proposal will be required to show that it does not conflict with the overall objective of the Green Belt which is to maintain the identity and landscape setting of the City and Midlothian towns by clearly identifying their physical boundaries and preventing coalescence. This policy states that housing will normally only be permissible where it is required for the furtherance of an established Green Belt activity, as detailed above. The applicant will be required to show the need for the new dwelling is permanent; cannot be met within an existing settlement; and that the occupier will be employed full-time in the associated countryside activity;

**ENV6 Special Landscape Areas** states development proposals in such areas will only be permitted where they incorporate high standards of siting and design and where they will not have a significant adverse effect on the special landscape qualities of the area; **ENV7 Landscape Character** states development will not be permitted where it may significantly and adversely affect local landscape character. Where development is acceptable, it should respect such character and be compatible in terms of scale, siting and design;

**ENV11 Woodland, Trees and Hedges** states development will not be permitted where it could lead directly or indirectly to the loss of, or damage to, woodland, groups of trees and hedges which have particular amenity, nature conservation, biodiversity, recreation, landscape, shelter or historical value or are other importance;

**ENV15 Species and Habitat Protection and Enhancement** states development that would affect a species protected by European or UK law will not be permitted unless: there is an overriding public need and there is no satisfactory alternative; a species protection plan has been submitted, which is based on survey results and includes details of the status of protected species on site and possible adverse impact of development; suitable mitigation is proposed and agreed; and the development is not detrimental to the maintenance of European protected species at a favourable conservation status; and

**ENV19 Conservation Areas** states within or adjacent to conservation areas, development will not be permitted which would have any adverse effect on its character and appearance. In the selection of site, scale, choice of materials and details of design, it will be ensured that new buildings preserve or enhance the character and appearance of the conservation area. Traditional natural materials appropriate to the locality or building affected will be used in new buildings.

**Planning Issues:** The main planning issue to be considered in determining this application is whether the proposal complies with development plan policies unless material planning considerations indicate otherwise. Any representations and consultation responses received are material considerations.

#### Principle of Development

The Green Belt surrounding Edinburgh plays an important role in safeguarding and maintaining the landscape settings of the city and the individual settlements of Midlothian. The Green Belt helps to maintain the character and identity of individual settlements by restricting coalescence of neighbouring settlements. In order to ensure that the Green Belt is maintained and that settlements avoid coalescence planning policies do not support development within the Green Belt except where it is required for the furtherance of existing acceptable uses. The primary aim of Green Belt policy is to maintain separation between settlements.

The proposed development would result in a new house within the Green Belt. The applicant's agent has not suggested or demonstrated that the proposed house is necessary to agriculture, horticulture or forestry, nor is it required to provide opportunities for access to the open countryside, is related to other uses appropriate to the rural character of the area or is part of a development that meets a national requirement. The applicant's agent has also not provided any information to demonstrate that the house is required for the furtherance of an established Green Belt activity.

Indeed, the applicant's agent has stated they are not trying to justify that the proposed house is in accordance with Green Belt Policy. However they are of the opinion that the site does not fulfil the role of a Green Belt site, that the proposals represent an appropriate development at this location and that whilst this type of development is not normally permitted at Green Belt locations, this represents an instance where development can be permitted without undermining the ethos of the Green Belt policy. They state the proposals would represent a credible exception.

The Planning Authority acknowledge there is a history of development within the Green Belt in this area of Lasswade, however a significant portion of this predates the adoption of modern Green Belt policies. The sporadic infill ribbon developments of the 1960's and 1970's, such as those on the North side of Church Road, have diminished the sense of separation in this area of Midlothian. However the generous plot sizes and extensive areas of woodland mean that the area retains a distinctly non-urban character that warrants inclusion within the Green Belt.

The decisions of the past should not be used to justify further infill development today. It is clear that the previous applications for houses at Orchard House and School Green, referred to by the applicant's agent, were approved as exceptions to planning policy given the design of the houses, not to be seen as a precedent for other houses contrary to policy in the area. Whilst these were approved at Planning Committee and Local Review Body, these were ultimately the decisions of the Council. A more recent application for a house adjacent to Coppertop was refused as this did not comply with Green Belt policy.

The surrounding Green Belt is a sporadic, well-spaced area which helps create a balance between the built and natural environment. The MLDP states that the Green Belt plays an important role in protecting the landscape setting, character and identity of both the City and the settlements in Midlothian. The proposal for a further infill in the area would undermine the characteristics of this area of the Green Belt.

A number of supporters have stated that if approved, the house should not act as a precedent for further houses in the area but be considered as a one-off design. If the quality of the design of the house and surrounding landscaping is the only factor used to determine whether an application is refused or granted the Green Belt will be filled in one development at a time. This is why the Green Belt policy is so restrictive to development, approving the development which meets with the relevant criteria.

Therefore there is no support for the proposal in terms of policy RD1 of the adopted Local Development Plan, nor are there material planning considerations to support the proposed house.

There is policy support in the MLDP for additional houses within housing groups where these meet particular criteria, this relates to sites within the countryside. The MLDP and related Supplementary Guidance are explicit that this does not apply within the Green Belt. This policy is therefore not relevant to this proposal.

#### <u>Design</u>

The Lasswade and Kevock Conservation Area appraisal states, where acceptable in principle, a high standard of contemporary design is welcomed provided careful attention is paid to scale, proportions, details and the use of materials and that these relate to the character of the conservation area. There are a number of design approaches possible for developments in this area and in general terms high quality traditional or modern forms of development could be acceptable. A contemporary development, clearly of its time yet respectful of its context, could be an appropriate development solution. Such an approach may use traditional materials in contemporary manner, or modern materials with a historical form of building. The conservation area policy ENV19 advises that innovative, well-designed contemporary buildings may be acceptable provided that the character, appearance and materials used complement, and do not have an adverse impact on, the location.

The proposed house is contemporary in design and treatment of materials, clearly designed to fit into the site, set partially into the existing ground levels. The design and integration into the ground would minimise the visual impact on the area, through low scale development, lightweight large areas of glazing and materials sympathetic to this location within a conservation area and special landscape area.

Whilst this architectural approach is distinctly different to the design of some of the neighbouring houses, this solution was clearly arrived at in order to respect the scale of buildings in the surrounding area, to accommodate the change in ground levels and ensure that the resultant building would not be overly dominant to the surroundings. The applicant has carefully considered the site's context and arrived at a design solution which ensures that the impact on the character and appearance of the area is minimal whilst creating an interesting and innovative building. The Planning Authority consider that the proposed development, in terms of its design, will preserve the character and appearance of the conservation area.

#### Landscaping

A number of trees have been felled within the site and the surrounding area which have opened up views into the site. This felling was allowed through various Works to Trees applications. Although the loss of trees has had a relatively stark impact on the previously wooded area, this was considered acceptable. Should planning permission for a house at the site be approved, this would allow the opportunity for planting to help integrate the house into the area appropriate to this sensitive area.

The Council's Biodiversity Consultant stated that if trees are proposed to be removed for this development, consideration should be given to the need for a bat survey of affected trees by a suitable qualified ecologist. The applicant's agent has confirmed that no further trees are to be felled in relation to this development.

### Amenity for occupants and neighbours

Sufficient garden ground will be provided for the proposed and existing houses.

The distances between the proposed and existing surrounding properties meets the required standards.

No details of the boundary treatment to the shared boundary with the garden at Barony House have been submitted. There is potential for overlooking from the proposed house and garden to the garden ground of Barony House as well as overlooking from Barony House's to the proposed house and garden ground. This would impact on the amenity and privacy of the existing and proposed occupants.

#### Road Safety

The proposed vehicular access is close to a bend on Green Lane, which is a single track private road and unable to accommodate two-way traffic flow. The Policy and Road Safety Manager and a number of objectors have raised road safety concerns over the proposal.

The proposed access being close to a bend in the road means that there will be little visibility for vehicles using Green Lane of vehicles using the site access. Green Lane itself is accessed from Church Road, which is narrow and has sections which are unable to accommodate two-way traffic flow with no separate pedestrian facilities. There are restricted sightlines for drivers emerging onto Church Road from Green Lane.

Although the road network in the area does not at present meet current road safety standards, it appears to be operating satisfactorily at present. However this is not a route suitable to accommodate additional traffic, albeit from one additional house. It would not be in the interests of improving road safety to allow further developments which would increase traffic levels on these roads.

#### Other matters

The supporting statement makes reference to solar panels but these are not shown on the submitted plans.

A number of representors have commented on the impact of the proposed house on Barony House. Whilst the proposed house is within the garden ground of the category A listed building, the position of the site and house within the site is such that it will not have a significant adverse impact on the setting of Barony House. Any future applications for the area, including a driveway along the perimeter of Barony House, would be considered on its own merits and in line with the MLDP.

With regards to the construction at the site, mitigation measures regarding ground conditions and contamination and/or previous mineral workings must be considered. The Council's Environmental Health Manager has no objection to the proposal but recommends that conditions be attached to protect future occupants of the site and neighbouring land from the potential impact of contaminated land. A scheme mitigating any contamination of the site and/or previous mineral workings, and the submission of a validation report(s) confirming the approved works have been carried out shall be required by planning condition should permission be approved.

Although the Environmental Health Manager recommended a condition restricting the hours of construction at the site, this is better controlled by their own legislation rather than through planning measures.

If permission were granted, a condition would be attached requiring the house to be connected to broadband. As the proposal is only for one house, there would be no planning obligation required to improve the local infrastructure.

All letters of representation are considered in the assessment of the application, regardless of the nature of the relationship with the applicant and the address of the representors. Only material planning considerations are taken into account in the assessment of the proposal.

The case officer for the application is unaware of any letter stating that there would be no development at this site. Any application is considered on its own merits in line with the adopted MLDP.

The following comments are not material planning considerations in the assessment of the application:

- any damage to the surrounding roads;
- the current maintenance of the Green Lane;
- the history of the applicants and the applicant's agent; and
- any employment generated by approving the house.

Overall, there is no policy support for a dwellinghouse at this site within the Green Belt, nor are there any material planning considerations which would otherwise justify approval.

Recommendation: Refuse planning permission.

# **Refusal of Planning Permission**



Town and Country Planning (Scotland) Act 1997

# Reg. No. 19/00610/DPP

APT Planning And Development Ltd 6 High Street East Linton EH40 3AB

Midlothian Council, as Planning Authority, having considered the application by c/o APT Planning And Development Ltd, Mr Neville Brown, 6 High Street, East Linton, EH40 3AB, which was registered on 12 July 2019 in pursuance of their powers under the above Acts, hereby **refuse** permission to carry out the following proposed development:

Erection of dwellinghouse and associated works at Land South East of Orchard House, Green Lane, Lasswade,

in accordance with the application and the following documents/drawings:

Document/Drawing.	Drawing No/Scale	Dated
Location Plan/Inc neighbours notified	211/p001 1:1250	12.07.2019
Topographical Survey	Garden Ground01/19 1:15500	12.07.2019
Site plan	211/p002 1:200	12.07.2019
Proposed floor plan	211/p101 1:50	12.07.2019
Roof plan (proposed)	211/p102 1:50	12.07.2019
Proposed elevations	211/p111a 1:50	12.07.2019
Proposed elevations	211/p112a 1:50	12.07.2019
Illustration/Photograph	211/p131	12.07.2019
Illustration/Photograph	211/p132	12.07.2019

The reason(s) for the Council's decision are set out below:

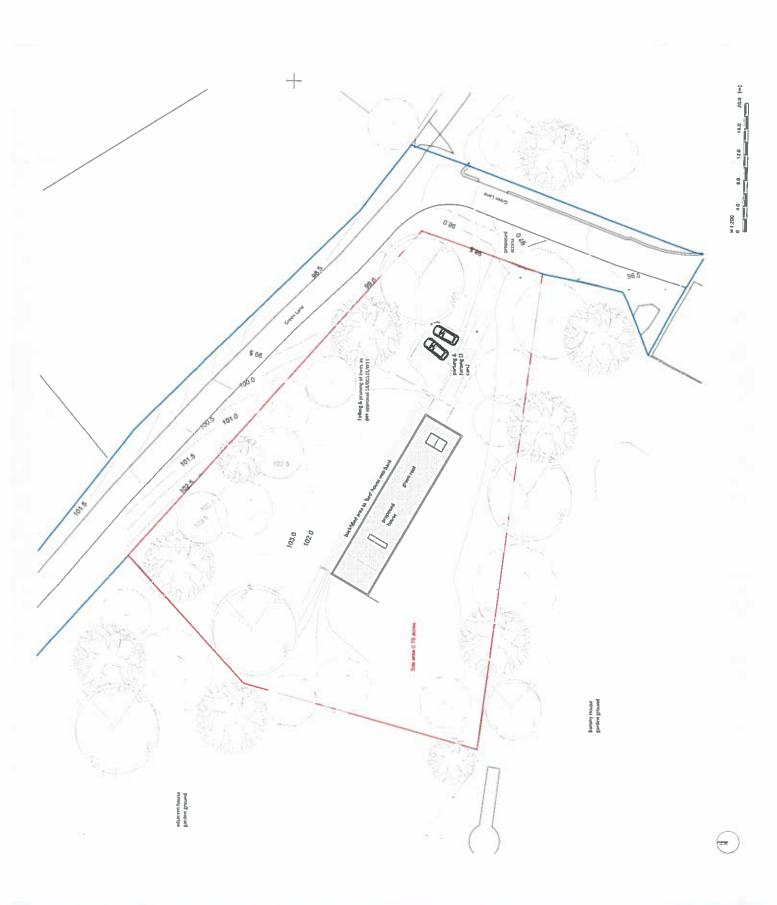
- 1. It has not been demonstrated that the house is required for the furtherance of an established Green Belt activity, nor that there are material planning considerations to otherwise justify approval of the proposal. The proposal is therefore contrary to policy ENV1 of the adopted Midlothian Local Development Plan 2017.
- 2. The proposed development has potential for overlooking between the proposed house and the garden ground Barony House, to the detriment of the amenity and privacy of the existing and future occupants. The proposal is therefore contrary to policy DEV6 of the adopted Midlothian Local Development Plan 2017.
- 3. Green Lane is a narrow road with insufficient width to accommodate two-way traffic and no separate pedestrian facilities. There are also restricted sightlines from Green Lane onto Church Road. The additional traffic associated with the proposed development will impact on the safety of the road. The road safety issues are a material consideration that warrant refusal of the application.

Dated 12/9/2019




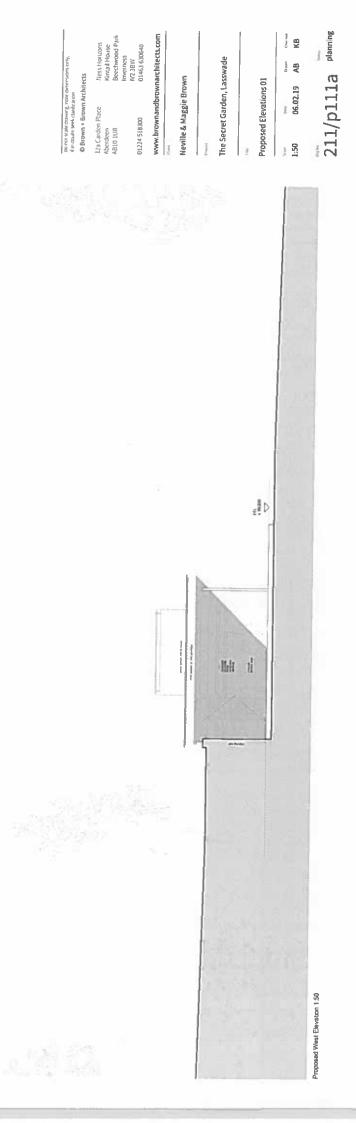
Duncan Robertson Lead Officer – Local Developments Fairfield House, 8 Lothian Road, Dalkeith, EH22 3ZN з., "

An Exact verse conversion of A An Exact verse conversion of A An Exact verse conversion A for Exact verse conversion A for Exact of A A for a for





brown #brown

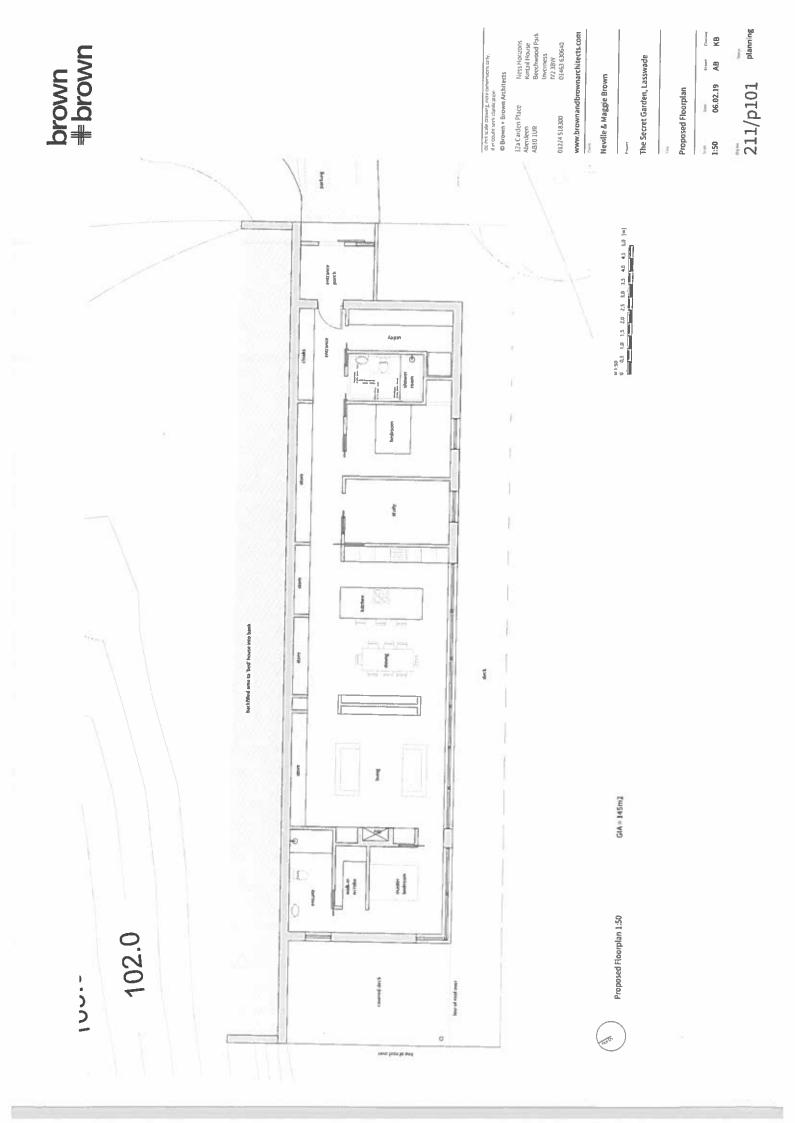


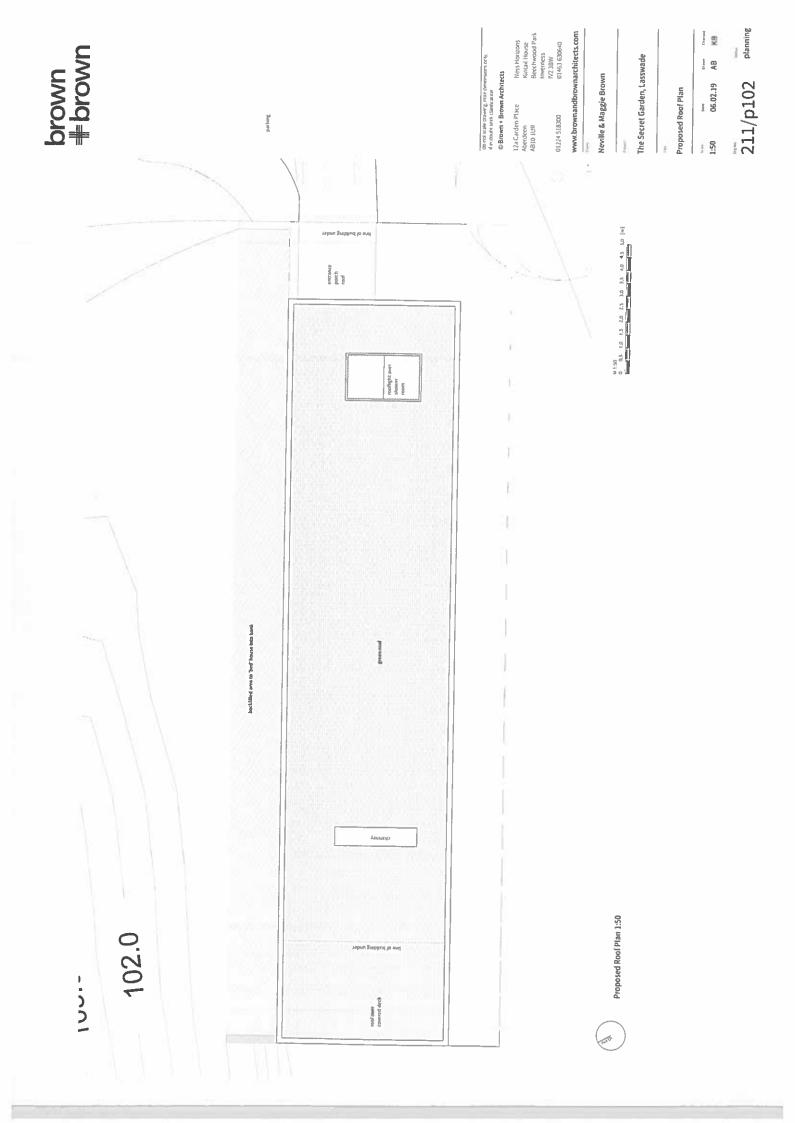


brown #brown

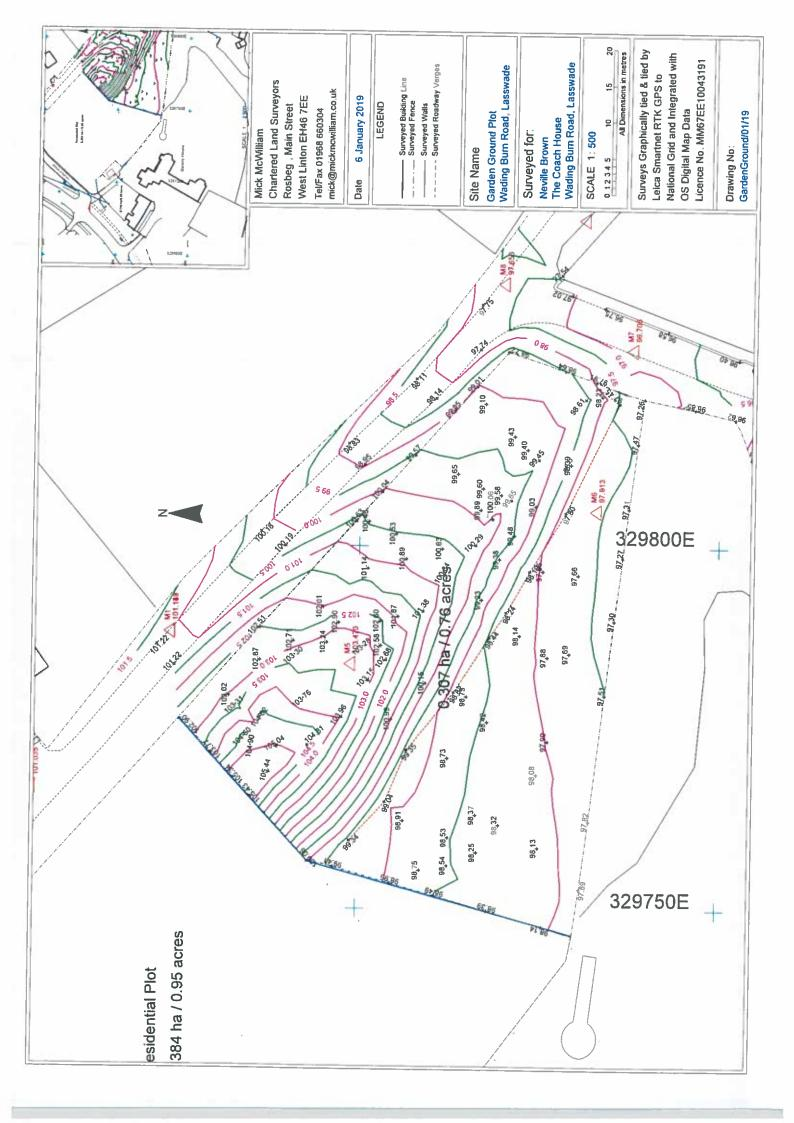












Good Evening,

It has come to my attention that my supporting submission below was sent to the incorrect email address. I do hope this isn't too late as my original email was sent within the correct time frame.

Thank you, Caroline Daw

From: Caroline Daw Sent: 26 December 2019 15:21 To: <u>Peter.Arsndorf@midlothian.gov.uk</u> <<u>Peter.Arsndorf@midlothian.gov.uk</u>> Subject: Planning Application Ref : - 19/00610/DPP

Planning Application Ref : - 19/00610/DPP

Dear Sir

I refer to your letter dated 12th December and write to confirm my continued support for the proposed 'Dwelling House'.

Having carefully considered the reasons for refusal; the applicants LRB submissions and their supporting traffic safety assessment I comment as follows;

**Reason For Refusal 1** 

The committee report accepts that the application represents an excellent, site specific design

and that the proposed new home would not have a detrimental impact on the character or setting on the Conservation Area or the listed Barony House. The Local Review Body, in determining another nearby application at School Brae, concluded in February 2018 that;

"The proposed dwelling by means of its siting, form, design and materials fits into the landscape and is not detrimental to the green belt, special landscape area or conservation area and as such does not undermine the spirit of those development plan policies designed to protect the local landscape and green belt".

The School Green site while covered by the same planning policies as the applicant site is in a considerably more prominent location which is visible across the North Esk Valley.

In light of that recent School Green LRB decision, it would be incongruous if while accepting that the new home is an excellent, site specific design it was somehow considered to have a detrimental impact on the Green Belt

Reason For Refusal 2

The site benefits from an established mature boundary to Barony House which includes a substantial avenue of Lime Trees. I do not believe that the completed development would have any detrimental impact on the privacy or amenity of Barony House, but if it was felt greater protection was required, this could easily be achieved through additional planting or the introduction of a more substantial fence.

As noted above the planners state - the proposed new home would not have a detrimental impact on the character or setting on the Conservation Area or the listed Barony House, The proposals will therefore comply with Policy DEV6 of the LDP and can easily implement an appropriate scheme of landscaping to supplement an attractive location and allay any perceived concerns about overlooking and loss of privacy and amenity

**Reason For Refusal 3** 

The application site not only has an existing access but is in the same ownership as Green Lane and has enjoyed unfettered access for over 250 years.

There have been no reportable traffic incidents at the Green Lane/Church Road junction during the 20 year period that statistics have been available.

Recent access points have been permitted onto School Green where it was accepted that a single dwelling would not cause safety concerns despite not necessarily complying with strict interpretation of 'roads' requirements.

Development behind the Laird & Dog (former School site) was approved despite 8 new house taking access and egress on to a busy main road, with non-complying sight lines

Consent was given at LRB for new houses to access from Braeside Road, Loanhead onto Lasswade/Wadingburn Road, a despite inadequate sight lines. Loanhead/Lasswade Road is a very busy main road into Loanhead, with a 30mph limit reducing from a 40 mph limit.

The current application is certainly no worse, and arguably better, than those give approval on School Green and significantly better that the former School site and Braeside Road.

We note that the traffic expert concludes ....

The identified reason for refusal number 3 relating to the development is not correct as there are no traffic or road safety that arise from the proposals

# Conclusion

Having regard to the above we consider that there are no valid planning reasons for not granting planning permission.

Regards

Caroline Daw

 From:
 Peter Amsdorf

 To:
 Peter Amsdorf

 Subject:
 Planning Application Ref : - 19/00610/DPP

 Date:
 26 December 2019 13:48:43

Dear Sir

### Planning Application Ref : - 19/00610/DPP

We refer to your letter dated 12<sup>th</sup> December and write to confirm our continued support for the proposed 'Dwelling House'.

Having carefully considered the reasons for refusal; the applicants LRB submissions and their supporting traffic safety assessment we comment as follows;

#### **Reason For Refusal 1**

The committee report accepts that the application represents an excellent, site specific design and that **the proposed new home would not have a detrimental impact on the character or setting on the Conservation Area or the listed Barony House**.

The Local Review Body, in determining another nearby application at School Brae, concluded in February 2018 that;

"The proposed dwelling by means of its siting, form, design and materials fits into the landscape and is not detrimental to the green belt, special landscape area or conservation area and as such does not undermine the spirit of those development plan policies designed to protect the local landscape and green belt".

The School Green site while covered by the same planning policies as the applicant site is in a considerably more prominent location which is visible across the North Esk Valley.

In light of that recent School Green LRB decision, it would be incongruous if while accepting that the new home is an excellent, site specific design it was somehow considered to have a detrimental impact on the Green Belt

#### Reason For Refusal 2

The site benefits from an established mature boundary to Barony House which includes a substantial avenue of Lime Trees. We do not believe that the completed development would have any detrimental impact on the privacy or amenity of Barony House, but if it was felt greater protection was required, this could easily be achieved through additional planting or the introduction of a more substantial fence.

# As noted above the planners state - the proposed new home would not have a detrimental impact on the character or setting on the Conservation Area or the listed Barony House

The proposals will therefore comply with **Policy DEV6** of the LDP and can easily implement an appropriate scheme of landscaping to supplement an attractive location and allay any perceived concerns about overlooking and loss of privacy and amenity

#### **Reason For Refusal 3**

The application site not only has an existing access but is in the same ownership as Green Lane and has enjoyed unfettered access for over 250 years.

There have been no reportable traffic incidents at the Green Lane/Church Road junction during the 20 year period that statistics have been available.

Recent access points have been permitted onto School Green where it was accepted that a single dwelling would not cause safety concerns despite not necessarily complying with strict interpretation of 'roads' requirements.

Development behind the Laird & Dog (former School site) was approved despite 8 new house taking access and egress on to a busy main road, with non-complying sight lines

Consent was given at LRB for new houses to access from Braeside Road, Loanhead onto Lasswade/Wadingburn Road, a despite inadequate sight lines. Loanhead/Lasswade Road is a very busy main road into Loanhead, with a 30mph limit reducing from a 40 mph limit.

The current application is certainly no worse, and arguably better, than those give approval on School Green and significantly better that the former School site and Braeside Road.

We note that the traffic expert concludes .... The identified reason for refusal number 3 relating to the development is not correct as there are no traffic or road safety that arise from the proposals

Conclusion

Having regard to the above we consider that there are no valid planning reasons for not granting planning permission .

Holly and Chris Brown Now at 19 Keirin Road, London, E20 1GU From: To: Subject: Date:

#### Dear Mr Arnsdorf

I refer to your letter of 12 December 2019 and write to provide further comment for the Local Review Body.

I have carefully considered the Delegated Short Report including the three reasons for refusal and my further comments are as follows:

## **1** Green Belt

I consider the approval of this application will in no way be to the detriment of the principles of the green belt designation in the area.

## 2. Barony House

The delegated short report states, as I believe, that the introduction of the new house will not impact on the setting of the listed Barony House. The reason given for refusal is that it 'has the potential for overlooking'.

There is no visibility of the application house from Barony House or vice versa. The only potential overlooking is garden to garden. Further tree and hedge line landscaping along the border will easily ensure there is no overlooking and it is perfectly normal for further landscaping details to be covered by a condition.

## 3. Traffic concerns

## First reason for refusal.

Concern re lack of width for 2 way traffic and separate pedestrian facilities. For this rural road with limited traffic this line of reasoning is spurious. I walk this Green Lane almost every day and I have never seen two cars requiring to pass each other. Indeed I rarely see a car travelling along the road.

Passing places are effectively available at the entrance to Coppertops and at the bend in the roadway some 20 metres before the entrance to the applicant house. This is in my view more than adequate for a problem which in my view will rarely exist. To suggest that separate pedestrian facilities are not available is frankly laughable for this rural road.

# 2<sup>nd</sup> reason for refusal.

Restricted sightlines Green Lane to Church Road and the additional traffic will impact on the safety of the road.

In my experience traffic on Green Lane is very aware of the sightline issue at Church Road and takes great care when turning out of Green Lane. The addition of vehicles serving the applicant house will in my view not 'impact on the safety of the road'.

I would draw the LRB's attention to the development approved behind the Laird and Dog whereby the addition of some 8 new houses accessing/egressing at a dangerous corner on the busy main road, with difficult sightlines, was agreed by Highways and planning approval granted. The situation at Church Road/ Green Lane is deminimis by comparison and is in my view no reason whatsoever for refusal.

Yours sincerely lain Eason

Sent from Mail for Windows 10

## Esk Tower Green Lane, Lasswade Midlothian EH18 1HE

Mr Peter Arnsdorf Planning Manager Midlothian council Fairfield House 8 Lothian Road Dalkeith EH22 3ZN

CORP	ORATE RESOURCES
FILE	19 00610 DP
RECEIVED	08 JAN 2020
	MAC

04 January 2020

Dear Mr Arnsdorf

Local Review Body: Planning Application Ref 19/00610/DPP - Erection of dwellinghouse and associated works at Land South East of Orchard House Green Lane, Lasswade

Thank you for your letter of 12 December 2019.

With reference to the above Planning Application, I would like to confirm I stand by all my previous objections to this development in Green Lane, as stated in my original response.

Further, I have also signed the joint, detailed letter of objection from the Residents of Green Lane.

I am aware that there is a comparison being made between this proposed development on a heavily wooded site in a Conservation Area and the allowed development on the site near Pinocchio's Nursery in the village of Lasswade. This latter site was covered in Japanese knot weed and other scrub and weeds and generally a bit of an eyesore in the village and my observation would be that an appropriate house and garden there would only enhance the village and its surroundings. In contrast, this proposed development in Green Lane has already seen the removal of many mature trees (both here and on the previous development site of Orchard House by the same applicants) and the opening up of a wooded area. This has caused the destruction of wildlife habitat and a huge change of view for both residents of Barony House and Dunesk Lodge. I can only think that, if this development is allowed to go ahead, further trees would need to be felled and habitat destructed to make the currently very dangerous access and exit to the site truly viable. Also I am not aware of there ever having been vehicular access to any part of Barony House (of which this site is part of the original garden and grounds) off Green Lane. A small gate was made in the perimeter fencing a couple of years ago and now an access has been put in place which would be wide enough for

vehicular traffic but in a most dangerous location. This opening does not give historical justification for access to the Secret Garden off Green Lane.

This little enclave, in what is becoming an encroaching suburbia, is surely worth keeping intact. To allow this development would open the door to several other applications in the Lane which, in my opinion, would be unsustainable from a traffic point of view not only in Green Lane but the already dangerous Church Road junction. Also the current fairly abundant wildlife would suffer greatly.

Please would the LRB uphold the original Planning Decision of 12 December 2019.

Yours sincerely



Wendy J Macmillan (Mrs)

Mr. James Marshall Mr. Vincent Quercio Greenlees Green Lane Lasswade EH18 1HE

	CRATE RESOUR	CES
RECEIVED	08 JAN 2020	
	MAC	

Mr Peter Arnsdorf Planning Manager Midlothian Council Planning Department Fairfield House Lothian Road Dalkieth EH22 3ZN

5 January 2020

Dear Peter,

Review Body: Planning Application Ref 19/00610/DPP. Erection of dwellinghouse and associated works at Land South East of Orchard House, Green Lane Lasswade.

We are in receipt of your letter dated December 12, 2019 regarding the rejection of the above referenced application by Duncan Robertson on September 12, 2019. We support the rejection of this application.

1. ENV1 is very specific regarding the furtherance of an established Green Belt activity in order to gain approval. This development is obviously not eligible for approval based on ENV1.

1

- 2. Green Lane is unable to support additional traffic and the traffic study substantiates this. Both Green Lane and Church Lane are unable to accommodate two-way traffic and there are no pedestrian facilities whatsoever. Any additional development, will certainly impact safety. Construction traffic should also be considered.
- 3. After examining the applicants Review Statement we fail to understand why the rejection would be overturned. The Review Statement makes reference that this application should be exempt from Green Belt policies. Green Belt policies are in place for a reason. The Review Statement also makes reference regarding case officer engagement or lack thereof. Having utilized a professional planning firm, I find it astounding that the firm or applicant did not engage the planner as needed. Trying to discredit the planner is ridiculous. The planners that Midlothian employs are professional and their decision should be adhered to.
- 4. DEV9, ENV6, ENV11, ENV16, ENV19 and ENV23 all support the rejection of this application one way or another.
- 5. The tree felling on this plot was supposedly intended to preserve the woodland and not to decimate it. It is now a grassy barren building plot. The approval for the tree removal on this plot needs to be looked into by the Council. The photos provided with the Review Statement perhaps should have been taken prior to the decimation of the woodlands.
- 6. The report issued by TPL was funded by the applicant and should be struck. The Traffic Study provided by the Council is impartial and to weigh any decision on anything else is absurd. Why did TPL not provide not provide photos of the Church Lane/Green Lane corner with their Review Statement? TPL also states that Green Lane is unable to support construction traffic without alterations. This alone would further impact and help to destroy this amazing place.

- 7. This plot never had access. The applicants simply cut a hole in the fence, installed a gate and eliminated a piece of the embankment.
- 8. The impact this development will have on Barony House will be significant. Barony House is of such historical significance, development should not be allowed. Orchard House was allowed years ago and need I say more.
- 9. There is not one resident of Green Lane that supports this application. Letters of support are coming from individuals as far away as Inverness but none have been generated from Green Lane residents.

If this development is allowed, it will open the floodgates for even more development on Green Lane and will destroy what Green Belt and Conservation policies are intended to protect. This area is unique! We urge the Midlothian LRB to reject this appeal as an approval would simply be making a mockery.

Regards	
Vincent Quercio	
James warsnan	

 From:
 Peter Amsdorf

 To:
 Peter Amsdorf

 Subject:
 LRB Ref: 19/00610/DPP

 Date:
 04 January 2020 11:44:42

#### Dear Peter

Local Review Body: Planning Application Ref 19/00610/DPP - Erection of dwellinghouse and associated works at Land South East of Orchard House, Green Lane, Lasswade.

Thank you for your letter of 12 December 2019. This is to restate our objection and to support the decision made by Duncan Robertson on 12 September 2019 to reject the application. We agree with the reasons set out in that rejection notice:

- It has not been demonstrated that the house is required for the furtherance of an established Green Belt activity, nor that there are material planning considerations to otherwise justify approval of the proposal. The proposal is therefore contrary to policy ENV1 of the adopted Midlothian Local Development Plan 2017.
- The proposed development has potential for overlooking between the proposed house and the garden ground Barony House, to the detriment of the amenity and privacy of the existing and future occupants. The proposal is therefore contrary to policy DEV6 of the adopted Midlothian Local Development Plan 2017.
- Green Lane is a narrow road with insufficient width to accommodate two-way traffic and no separate pedestrian facilities. There are also restricted sightlines from Green Lane onto Church Road. The additional traffic associated with the proposed development will impact on the safety of the road. The road safety issues are a material consideration that warrant refusal of the application

This is consistent with the previous decision made to refuse Coppertop (17/00782/DPP). It is appropriate that the reasons for that refusal should further apply here, namely;

- It has not been demonstrated that the house is required for the furtherance of an established Green Belt activity. The proposal is therefore contrary to policy ENV1 of the adopted Midlothian Local Development Plan 2017.
- Church Road is a narrow road with insufficient width to accommodate two-way traffic and no separate pedestrian facilities. The additional traffic associated with the proposed development will impact on the safety of the road. The road safety issues are a material consideration that warrant refusal of the application.

Were the Local Review Body (the "LRB") to overturn the decision they would also be going against the decision to refuse Coppertop and that would be re-submitted as would other new plans for development in this area.

We have read the applicants Review Statement and note that there is nothing new raised in that document that would merit the rejection to be overturned. The applicant contends that this application should be exempt from Green Belt policy, we disagree and can find no reason for this to be reconsidered. The plot is right at the heart of the area's Green Belt. It is not erroneously caught in Green Belt due to a "blanket designation" - this is not how Green Belt works.

The Review Statement makes several references to there being no engagement from the case officer during the application process. There is no requirement for such engagement and this is not a valid reason to reconsider the application. Midlothian Council offers a Pre Application Advice Service which the applicant was at liberty to utilise but to the best of our knowledge did not.

The Review Statement acknowledges that the application does not adhere to policy ENV1 which was one of the reasons why the application was rejected.

We request that the LRB concur with this and further consider the following policies in its determination: DEV9, ENV6, ENV11, ENV16, ENV19, ENV23. Application of these policies support the decision to reject the application.

Given that the plot forms part of the original grounds of Barony House we request that the LRB also consult with Historic Environment Scotland on the appeal.

It is not sufficient to say that the design is low key or "fits into the landscape"; this is a subjective statement. The fact remains this is a modern new development in a well preserved conservation area of predominantly historic character houses and green spaces.

Approving the application would result in coalescence of modern design (it is right next to Orchard House) which is inconsistent with the vernacular. It would open the door to transforming this conservation area with its historic and famous buildings into a modern suburb.

It is likely to detract materially from the existing character and appearance of the Lasswade and Kevock Conservation Area, of which the scheme area is a part. Therefore the proposal also fails policies DEV2 and DEV6 part A (which means it must also fail policy ENV16).

The Review Statement asks the LRB to look at the application afresh and "not be hamstrung by policies". We trust that policies will be appropriately applied.

The photos in the Review Statement are misleading. They show images of a plot that appears contemporary, flat and ready for development. This scheme plot was until very recently a beautiful woodland area with thousands of daffodils in Spring as it was originally part of the market garden of Barony House. A recent tree removal that was approved appears to have been liberally applied to fell a large amount of native woodland from this area. It has then been levelled and grassed. This area should be restored with native trees. The tree felling approval was misapplied and was never meant to permit a levelling of the space. This needs to be reviewed by the Council.

We live in Barony House, a precious Grade 1 listed property carefully looked after with oversight from the Planning Department. To quote another objector from the original application, the scheme "is located within the historic curtilage of the building's policies

and is visible from the garden ground, it will therefore will have an adverse visual effect on the immediate locality. The proposed building's scale, design and materials are not in keeping with nor do they reflect the architectural design of other properties in the area."

We further support the planning department's rejection of the application due to its overlooking Grade 1 listed Barony House. As we noted in our original comments:

The plot and the principal elevation of the proposed development are and will be visible from within Category A listed Barony House and from the gardens.

The plot can be seen from the rooms used by Sir Walter Scott in the original thatched part of Barony House built in the 1780s, for example. Furthermore, the Lime Tree avenue mentioned does not provide a screen to the plot, particularly in winter.

Barony House will be exposed to the new house as the plot forms a part of the historic garden of Barony House. A large amount of healthy trees have sadly been destroyed on this plot, adding to the exposure.

We are unable to submit photographs on this forum but send an open invitation to the Planning Department and Historic Environment Scotland to visit Barony House at their convenience to confirm the above.

Some of the letters of support to the original scheme appear to have been written by the applicant for others to submit, the LRB should carefully review these and put them into context against the 22 objection letters most of whom are from people who live here.

Turning to the report from Transport Planning Ltd (TPL) written by Mr Kenny Fearnside; this has been paid for by the applicant and is not an independent analysis. It should not overturn the original points made by the Policy and Road Safety dept about Green Lane in this application and Church Rd in 17/00782/DPP.

Green Lane was originally built for horse-drawn access to the rear of Barony House for the Gardner for his cottage and to the stables. This is acknowledged by the applicants and the TPL report. It was not designed for multi-vehicular access. It is not suitable for construction traffic. TPL agree that the lane would need to be heavily altered to permit this. The LRB must therefore consider that the applicant is seeking to build a house on greenfield land *and* also construct a new road in a conservation area.

Once this has been done this will open up the surrounding area to further development. Applicants will site this application as precedent. There are up to 7-10 plots of similar size within a short area that could turn this historic conservation area into a new development suburb.

TPL's analysis confirms that Green Lane forms a part of the historic story of Grade 1 listed Barony House and we once more request that the LRB consult with Historic Environment Scotland about the development and the construction of a new road.

Rather astonishingly, TPL argue that the lack of accidents on the road in the last five years is a justification to widen it, allow access to heavy duty construction traffic, set a precedent for increased vehicular access, and provide a road for further development of Green Lane and Church Road.

TPL does not address the issue of safety and access concerns caused by construction

traffic.

Mr Kenny has subsequently left TPL. He is a member of Living Streets which is a charity that promotes walking. It is hard to think that Living Streets would condone converting Green Lane into a road that provides for construction access, multi-vehicle access, using arguments like a lack of accidents to open up roads to cars and construction equipment, and opening up the Conservation area generally to more traffic and more development.

The photos that TPL have used are also misleading. The access areas shown are in fact private driveways for local residents. They have also not provided photographs of the very tight corner from Church Rd which is already dangerous and next to an electricity substation unit.

TPL's report is questionable and should be set aside - it provides no new planning considerations.

In summary, the applicant has presented no new material planning considerations to suggest that the refusal should be overturned.

We have always got on well with Mr and Mrs Brown and appreciate their desire to stay in the local area. However, there are homes that regularly come up for sale here and there is no reason that the applicants should have a special exemption to the Green Belt policy which is very clearly applicable as agreed by all parties.

We, like other residents in this historic area, recognise that we have a duty of trust to hand this area on to the next generation and leave it in at least as good condition as we found it. Living here has its costs - we have poor broadband, poorly maintained roads and we spend our own money taking care of the buildings and precious green space. We are pleased that the planning department recognised the importance of this special area and urge the LRB to do the same.

There are almost a thousand new homes being built within a two mile radius of this small precious green space. With so much new housing within a very short distance, the LRB should reflect on whether there really is any need to contravene Green Belt policy, the advice of the Policy & Road Safety dept, a significant majority of nearby residents, the Lasswade District Civic Society and its own Planning Department.

Kind regards,

Steve and Jill Davies

Barony House, Lasswade

Peter Arnsdorf, Plannning Manager, Midlothian Council, Fairfield House, 8 Lothian Road, Dalkeith.EH22 3ZN

#### Dear sir,

Having lived in this area for more than 30 years, I would again like to object to this application. Green Lane is not council maintained, and is an unlit, single width road. The junction with Church Road is particularly difficult, and at certain times of day cars are often maneuvering into the head of Green Lane to let others past as it is local 'rat run' from Loanhead. There have been many near misses and accidents between neighbours (and postman) and there are often walkers, dogs, and wheelchair users from the nursing home in Kevock to watch out for too.

The area is in the grounds of the historic Barony House, where it used to be a wood land garden full of spring bulbs and attractive trees. Over the past years there has been constant cutting, resulting in a mature avenue of lime trees disappearing and large lime, beech and maple trees have been systematically cut down, and this in a conservation area! More recently, 'woodland management' has resulted in an area being clear -felled and levelled to create a 'site', in advance of planning being granted! Barony House was originally built for one family, and it has already been carved up to create three properties within the policies.

In the past 32 years there has never been any access into the applicant's plot from Green Lane, it was only though Barony House. A small gate was created last year, on a blind corner, having first removed a huge mature tree from the route and four small cherry trees from the bank on the bend.

The proposed site is in the green belt (ENV1) and conservation area (ENV19) and as such, should be protected. It is a much used natural wildlife corridor for the Esk river valley. If the green belt is allowed to be eroded in this way, we will loose these incredibly important areas for future generations.

I strongly urge that for these reasons this application is refused.

Yours faithfully

**Heather Long** 

Dunesk Lodge Green Lane LASSWADE Midlothian EH18 1HB

CORP	ORATE RESOURCES
FILE:	
RECEIVED	0 8 JAN 2020

Mr Peter Arnsdorf Planning Manager Midlothian Council Fairfield House 8 LothiAN Road DALKEITH EH22 3ZN

Dear Sir:

### Application Reference Number 19/00610/DPP

I stand by the objections I made in the first instance, the main reason being that this site represents Green Belt and Conservation and I always thought that conservation meant conserve. This is what makes this area unique and bearing in mind the narrowness of the lane, was never intended to be built up.

In the Application there are many reference to the access to this site. I presume that when Mr Brown sold the previous properties he did not retain the original access, and would ask why he did not. I had not understood that one could just cut a hole in a fence, gradually enlarge it and treat this as an access, especially a couple of yards from a 90 degree bend. I live adjacent to this and I can tell you that for a single lane there is a fair amount of traffic and I have seen a few 'near misses'. I therefore think the socalled access is in a dangerous position.

Also the plan for this building is certainly not in keeping with this residential area and I think looks like an extended bus shelter. Because of Mr Brown we have already been left with a building which I think is entirely out of character with the area, and indeed is an eyesore.

I should also like an explanation as to why, when this application has been turned down by quaified Planners and the Highways department, it is even being considered.

Finally, looking at the website I find it unusual that all the supporters for this plan live in Kevock Road and socialise with the Browns. I would not think it appropriate for them

to have views as they do not live in Green Lane, nor do their properties adjoin it and so this proposal will not affect them in any way.



Marjorie M Liston (Mrs)

1

٩.

From:	
To:	Peter Arnsdorf
Subject:	Planning Application Ref 19/00610/DPP - Appeal to LRB
Date:	07 January 2020 12:53:26

#### Dear Mr Arnsdorf

Thank you for your notice of appeal to the LRB. I write on behalf of the committee of Lasswade District Civil Society.

We continue to object to this proposal as the essential points raised in our initial objection have not been addressed.

Dealing with traffic first, there is some new information from the applicants about alterations to Green Lane and its intersection with Church Road. It is suggested that this reason for refusal is 'incompetent'. However this new information does not address the issue of traffic on Church Road. The applicant's correspondent has put forward their views on, and interpretation of, some guidance documents relating to traffic on rural roads and noted their lack of specificity. They have interpreted this as being permissive. Our view as local residents is that, given the lack of specificity, members' reports of unsafe situations on Church Road, where traffic and pedestrians share the carriageway, means ANY increase in traffic is unwarranted. The planning committee has previously accepted this as a material issue in application 17/00782/DPP at Coppertop, an application to build a single house, where the increase in traffic on Church Road was deemed relevant in refusing permission, making this reason for refusal, quite clearly, competent. As their document does not address this issue at all, it is unclear how 'engagement' with planning officials would have resolved this.

The issue of precedent arises again in the supporting document from the applicant's agent. They are anxious to use an example of where permission to build on Green Belt has been granted in the past. The planning application at Coppertop also shows it has been refused in the recent past. A particular quote from the Local Review Body's conclusion about School Green is presented -

"The proposed dwelling by means of its siting, form, design and materials fits into the landscape and is not detrimental to the green belt, special landscape area or conservation area and as such does not undermine the spirit of those development plan policies designed to protect the local landscape and green belt"

Herein lies the essential weakness of this aspect of their case. It is the siting of this development that is clearly much different. The refused development at Coppertop is much closer to this development and the Coppertop site is much more like this one, being surrounded by Green Belt land. In contrast the development on School Brae was on the edge of the Green Belt and on agricultural land, which the committee accepts is of less natural heritage value. Again no evidence of a change in situation is given to back up the agent's opinion that this plot should not be classified as Green Belt, it is simply one opinion from a party who has a clear conflict of interest. With the approach of Edinburgh being all too obvious, and the built boundary of Edinburgh soon to be just one kilometre away from this site, this land clearly does serve the function of Green Belt, both

the purpose of clear delineation of communities and preserving a balance between the built and natural heritage environment.

The 'holistic view' by the LRB, sought by the applicant, would be that permitting this development crosses a line with an end result of Green Belt being covered over by individual developments. Therefore, it should be refused.

Yours sincerely, Keith Chapman

CORP	ORA	TER	ESOURCES
FILE			
RECEIVED	8 0	JAN	2020

Mr Peter Arnsdorf Planning Manager Midlothian Council Planning Department Fairfield House 8 Lothian Road Dalkeith EH22 3ZN

3 January 2020

Dear Mr Arnsdorf

## Green Lane residents' response to the developers' appeal

## <u>Re: Planning Application Ref 19/00610/DPP – Erection of dwelling house and associated works at</u> Land South East of Orchard House, Green Lane, Lasswade

With reference to our previous objections to the proposed development in Green Lane, Lasswade, we would like to state collectively that we still object to this development and that the appeal has no validity. All the points raised by objectors remain unanswered.

#### Vehicle Traffic

No solution has been presented to address the issue of increased traffic. As stated previously, Green Lane is a narrow country lane with no street lighting. Cars cannot easily pass each other and there have already been collisions and near misses, though unreported. Refuse collection vehicles and commercial vehicles are also a factor requiring additional care. Egress from Green Lane to Church Road is extremely hazardous and made worse by commuters using Church Road as a 'rat run'. Ingress into Green Lane is also sometimes a challenge, with cars reversing to and fro to allow the exiting car room to access Church Road. To make matters worse, the proposed development's entrance onto Green Lane is also on a blind corner. There has never been a vehicular access to this plot in Green Lane and with good reason.

#### Access to proposed development from Green Lane.

In a letter from Mr Kenny Fearnside, Transport Planning Ltd, under Notice of Review:

(form & supporting documents 3rd from bottom of list)

#### Development Proposals

'It is our understanding from the information provided that the proposal is for the potential ....

The application site and Green Lane are in the same ownership and have been owned together for over 250 years.

Vehicular access to the existing garden ground has therefore been available from Green Lane and Church Road throughout this time. The main access.... However, Green Lane and Church Road have historically provided unfettered access to the Gardeners Cottage and Stables (now demolished) as well as for garden maintenance etc. It is clear therefore that the proposed development site and the proposed construction of the single dwelling house would result in no additional access to Green Lane nor additional traffic on Church Road as there is a long established right of access. For clarity neither Barony House nor Orchard House have access rights onto Green Lane as all verges thereto are in the ownership of the applicants'.

This is of course, inaccurate. The developers only purchased their part of the lane from Penicuik Estates in 1990s and the available ordinance survey sheets show no access until 1909, where a plan attached, shows a footpath between Barony House and the corner of Green Lane accessing what appears to be a stable block. This pedestrian access has only recently been re-established and no vehicular access was ever a part of the rear boundary to Barony House.

#### Danger to other road users.

The danger to other road users has also been ignored. Dog walkers, children cycling, wheel chair traffic from Drummond Grange, horses with young riders from the local stables and pedestrians using the Braehead Footpath down to Lasswade village are also under threat from increased traffic.

#### Wildlife.

\*

Nothing has been mentioned in the appeal regarding the impact this development will have on the local wildlife. Roe deer are a common sight in Green Lane and have been for many years. Owls, bats, squirrels, rabbits as well as foxes and buzzards are also seen on a regular basis. This area is a sanctuary for wildlife and this will disappear if more development takes place.

#### Drainage.

The impact that the proposed development will have on drainage in the Lane has not been addressed. There has been wholesale removal of trees already on the plot and the loss of 'soakaway' ground due to the proposed house and paving will no doubt put further strain on the solitary drain in that part of Green Lane. 'Urban Creep' is a major issue and causing serious problems with drainage throughout Scotland.


#### ENV1 and RD1

ENV1 and RD1 were created specifically to protect conservation areas and the Green Belt. The developers wish to circumvent both ENV1 and RD1. Both state quite clearly that no new housing may be built unless it is to provide living accommodation to people employed in rural activities. This building is not going to benefit anyone except the developers. This speculative development does not satisfy the criteria of ENV1 or RD1 in any way. This historic garden, once part of the home of Sir Walter Scott, has been divided up into building sites for the developers' financial benefit.

**One final point.** We wish to draw your attention to the fact that no resident of Green Lane is in support of this development. We agree 100% with the Midlothian Planning Department that this application should be refused. All the letters supporting the application came from friends and family of the developers living as far away as Inverness, Aberdeen and the South of England. Make of this, what you will.

Yours Sincerely,

Signed by Residents of Green Lane, Lasswade, EH18 1HE as follows





Mr Peter Arnsdorf Planning Manager Midlothian Council Planning Department Fairfield House Lothian Road Dalkieth EH22 3ZN

CORPORATE RESOURCES FILE: CA QOGID DPP RECEIVED 08 JAN 2020

2 January 2020

Dear Midlothian Planning,

We are writing about planning application 19/00610/DPP and the fact that the applicant has requested a review.

We stand by our objections previously submitted. This is a conservation and Green Belt area. The laws and policies are in place to protect special places like this. My wife Sheila and I have lived here for many years and realize what a treasure this area is.

We have read the application for review and it appears to contain a lot of nonsense intended to create smoke.

Please stand by your decision, enforce policy and the law and reject this review.

With kind regards.

Coli

West Riding Green Lane Lasswade EH18 1HE

1

Netherhouse Green Lane Lasswade EH18 1HE

Mr Peter Arnsdorf Planning Manager Midlothian Council Planning Department Fairfield House 8 Lothian Road Dalkeith EH22 3ZN

CORPORATE RESOURCES FILE: 19 00 60 RECEIVED 0 8 JAN 2020 MARC

5 January 2020

Dear Mr Arnsdorf

#### Green Lane residents' response to the developers' appeal

#### <u>Re: Planning Application Ref 19/00610/DPP – Erection of dwelling house and associated works at</u> Land South East of Orchard House, Green Lane, Lasswade

Further to your letter dated 12 December 2019 in connection with the above, after having read through the applicant's appeal documents, I find that none of my objections were addressed. There is nothing new in the Review Statement and I stand by my original objections to the proposed development.

Below was my original objection comment:

Comment submitted date: Wed 07 Aug 2019

I would like to object to this planning application.

This is a conservation area and it is also in the green belt. Under the guidelines, both ENV1 and ENV 19 prohibit the construction of dwellings unless they meet the exact requirements stated. This dwelling does not meet any of the criteria.

I would also like to mention that the woodland around Green Lane is the home to Roe Deer, Owls and many other species of birds. Building here will endanger their existence. Caroline Donald.

**Yours sincerely** 

Caroane Donaid

# ACKNOWLEDGED 07.01.2020

Laureldene, 9 Kevock Road, Lasswade, Midlothian, EH18 1HT

Mr. Peter Arnsdorf Planning Manager, Midlothian Council, Fairfield House, 8 Lothian Road, Dalkeith, EH22 3 ZN

CORPORATE RESOURCES 1000GL DPV A FILE 07 JAN 2020 RECEIVED 4th January 2019. IE

Dear Mr Arnsdorf,

Local Review Body: Planning Application Ref 19/0061/DPP- Erection of dwellinghouse and associated works at Land to South East of Orchard House, Green Lane, Lasswade.

Thank you for your letter of 12th December regarding the above planning application and its referral for reconsideration to the Local Review Body on 18<sup>th</sup> February 2020.

Although I live in Kevock Road, I have an access from the rear of my property onto Green Lane and frequently walk the Lane and so I am well acquainted with the site in question. As you stated in your letter, my original representation, which was a material consideration in the determination of the Planning Application, will be taken into account by the Local Review Body. However, I would like to take this opportunity to add some further comments, which I have based upon the various reports and statements submitted as part of the Review. The planning proposals put forward in the Superseded LRB Review Statement, do not appear to be significantly changed or amended from the original proposals and therefore still do not comply with several important Midlothian Council Development Plan Policies and Guidance, namely :

#### ENV1 Protection of the Green Belt

This policy states that 'development will not be permitted in the Green Belt except for proposals that are necessary to agriculture, horticulture or forestry; or provide opportunities for access to the open countryside, outdoor sport or outdoor recreation which reduce the need to travel further afield or are related to other uses appropriate to the rural character of the area.' The applicants have still not shown that the proposed house is required for the furtherance of an established Green Belt activity or that the need for the new dwelling is permanent and cannot be met within an existing settlement and that the occupier will be employed full-time in the associated countryside activity. The applicants live in Kevock Road and do not work in any field related to a Green Belt activity. Their needs are already being met within 'an existing settlement' and potentially in the many new properties being built in the local area. So it could be argued that in compliance with this policy, there is no need for a further dwelling house in Green Lane.

#### **ENV6 Special Landscape Areas**

The proposal lies within the North Esk Special Landscape Area. I would suggest that constant infilling of garden ground within the Green Belt areas of this SLA erodes the very nature and essence of these special areas. The applicant's agent continually markets the proposals as a unique dwelling

house, which belies the fact that the majority of modern homes are now built to very high BREEAM Standards, it is the significant adverse effect on the special landscape qualities of this area, and Green Lane in particular, which are the important factor in this proposal.

The North Esk SLA is characterized by 'the rich cultural interest of this landscape and its popularity for recreation.' The wooded setting this landscape provides to the historic settlements of Lasswade, Polton and Dalkeith. There is a continuity of recreational routes through much of the valley, such as the rounded valley shoulders that slope down to the river south-west of Lasswade'.

Green lane is one such route, which links to other footpaths in the North Esk SLA. Its strong sense of naturalness and seclusion and the local scale of the Lane, will be totally undermined by a new modern glass and timber building. To state that this development will be invisible from Green Lane, and mould with the site contours, when the site ground levels are higher than the surface of the adjacent roadway, is ludicrous.

#### **ENV7 Landscape Character**

This policy states that 'development will not be permitted where it may significantly and adversely affect local landscape character. Where development is acceptable, it should respect such character and be compatible in terms of scale, siting and design'. This development does not respect the local landscape character and will have an adverse effect on the natural quality of Green Lane. The applicants have made no attempt to acknowledge or recognize the local landscape character, there is no mention of its importance and it is not recognized in any way, as a vital component of the house and garden design.

There is no indication in any supporting documents of a Landscape Plan covering the development of the site and its perimeter. When dealing with a site as sensitive as this one, landscape setting and design cannot just be left to pre-application discussions or to the imposition of planning conditions.

The new dwelling looks immediately onto Barony House, there is no information given regarding the treatment of this important boundary other than a questionable laurel hedge. There is no mention of a native screen hedge or native species being planted in keeping with the biodiversity and landscape character of the locality. This leads directly onto another important policy.

#### ENV11 Woodland, Trees and Hedges

Under this policy,' development will not be permitted where it could lead directly or indirectly to the loss of, or damage to, woodland, groups of trees and hedges which have particular amenity, nature conservation, biodiversity, recreation, landscape, shelter or historical value'.

The trees in the Kevock area create a dense cover and form a strong, contained, landscape framework within which individual houses are set. Kevock and Green Lane have a generally rural feeling, this character derives largely from its heavily wooded setting. The trees, are a mixture of mature indigenous and exotic garden species, and everywhere provide a strong sense of enclosure. The Conservation Area Appraisal recognizes that 'High hedges, including some old holly hedges, are dominant in Church Road and Green Lane, where they bound the house plots and are an essential part of the informal "rural feel" of the area'.

Many local wooded areas are of ancient or semi-natural origin and are a vital component, linking the wildlife corridors which form the North Esk Valley.

One such section of woodland is that which runs along Green Lane. Green Lane can be faintly seen on Roy's Lowland Maps of 1755 and the tree belt which bounds the development site along Green Lane appears as a wide belt of woodland planting on the first Ordinance Survey Map of Edinburghshire in 1854, clearly well established and probably planted in 1781 as the eastern boundary of Barony House. This woodland, which gives its name to Green Lane, has been an essential landscape element and green feature of the Lane for almost 250 years. It is without doubt a vital contributor the Green Lane's character, amenity, nature conservation, biodiversity, landscape structure and most importantly historical value.

This stretch of woodland has been the subject of no less than 5 Planning Applications, which have since 2016 systematically removed a large percentage of the woodland, leaving it open and exposed to windthrow. No attempt has been made to replant any of the trees lost, which would be good arboricultural practice, particularly in a Conservation Area and with a woodland of such historical provenance. 2 woodland felling applications relate to the development of Orchard House and the 400 trees promised as replacement planting do not appear to have been planted. 3 applications for tree felling relate to the southern part of the woodland within the application site.

The most recent application 18/00335/WTT, which removed 35 trees, has as yet seen none of the promised restocking of the woodland belt. The agent's report in connection with this application stated that 'replacement planting is proposed with species such as Oak, Pine, Lime and Sorbus to reflect the original planting scheme. With the opening up of the canopy, under planting of appropriate woodland shrubs, as well as wild flowers such as Scottish Bluebells, Primula, snowdrops etc will also be undertaken'. This has yet to take place. The application runs out on 14<sup>th</sup> June 2020.

As the Conservation Area Appraisal clearly states ..' If the wooded character of the area is to be maintained, the woodlands would benefit from a programme of woodland management and restocking.'

#### ENV15 Species and Habitat Protection and Enhancement

This MDLP policy states 'development that would affect a species protected by European or UK law will not be permitted unless there is an overriding public need and there is no satisfactory alternative'. There is a complete disregard in this application of any reference to local wildlife and its protection as a result of the proposed development. There is no mention in any of the applicant's supporting documentation of the importance of the site and adjacent woodland belt, on the local bat population, which is very evident in the area. A number of properties including my own, have colonies of visiting bats.

The applicant has not suggested undertaking a bat survey to assess the distribution of bats within the area or submitting 'A Species Protection Plan' based on survey results which, should also include details of the status of protected species on site and the possible adverse impact of this development. Suitable mitigation could also be proposed and agreed particularly when it comes to special bat lighting, which is so important in this area of low artificial lighting and no street lighting. This information would be helpful in assessing the proposals in more detail prior to any planning decision being taken.

#### **ENV19 Conservation Areas**

Lasswade and Kevock Conservation Area was designated in 1990 and policy states that within or adjacent to conservation areas, 'development will not be permitted which would have any adverse effect on its character and appearance'.

This proposed modern house could essentially be sited anywhere. It has a complete lack of regard to any materials used in the locality, which is generally stone built in traditional form, lodges, large scale dwellings and cottages. Traditional natural materials appropriate to the locality have not been used in the design. And whilst the design is clearly of its time, it does not respect its context. It could have been designed to use traditional materials in contemporary manner, or modern materials in historical form. Neither of these options has been taken and the 3D elevations of the proposals are very hard to interpret, with the building appearing squashed, elongated and out of scale.

In the selection of the site, the choice of materials and details of design, this proposal has ensured that the new building neither preserves nor enhances the character and appearance of the Conservation Area.

To quote from Midlothian Council's Lasswade and Kevock Conservation Area Appraisal . 'It is widely accepted that the historic environment is important and that a high priority should be given to its conservation and sensitive management. This includes buildings and townscapes of historic or architectural interest, open spaces, historic gardens and designed landscapes, ....These contribute to the distinctive character of the urban and rural environment, are a valuable part of our heritage'

Although Barony House is not on the HES Register of Designed Landscapes, it is a Garden of Historical Significance, and defined by Scotland's Garden and Landscape Heritage (formerly The Garden History Society) as being a garden of local importance. To see this landscape eroded further by yet another inappropriate house development is extremely disappointing.

The Lasswade and Kevock Conservation Area Appraisal also states that ' Maintenance, repair and re-use of existing buildings is the preferred option to redevelopment, unless this can be demonstrated to bring substantial improvement to the conservation area. For alterations, extensions and new building, it is essential that the existing character of the hamlet is respected'. I would strongly suggest that this proposal will not bring substantial improvement to the Conservation Area.

Barony House, built in 1781, an A listed historic house, is an important building and unique example in Midlothian, of a part thatched 'cottage orne' and is famous for its literary associations throughout Scotland. It enjoyed an undisturbed setting for 220 years until in 2005 planning permission was granted for what is now Orchard House. Local residents had to put up with an ugly dark red metal structure for ten years until the house was fully constructed. The curtilage of this listed building has, since 2005 been consistently damaged. It is the cumulative effect of this type of inappropriate development which, although small in scale is leading to the erosion of the character and appearance of the area. This is so clearly demonstrated by the development of Orchard House which bares little resemblance in architectural style to any local building and has now set a dangerous precedent from which it is hard for the Conservation Area to recover. Orchard House has damaged Church Road irrevocably and this new proposal will do the same damage to Green Lane. I am also unclear and bemused as to why there is no accompanying statement from Historic Environment Scotland, who are a statutory consultee in all matters pertaining to A listed buildings and their associated grounds.

#### Access to the Site and Road Safety

It should be pointed out that this site was formerly the southern part of the orchard and garden ground of Barony House and not 'a vacant area of land' as described in the Review Statement. The site was an area of woodland with some shrubs and spring bulbs, much of which has been deliberately cleared and seeded to look like an area ripe for development.

With regard to the access onto Green Lane, there was a footpath noted on the Ordinance Survey maps from 1909 to 1947, thereafter it disappeared. Once Orchard house was constructed a pedestrian access gate appeared in the boundary fence line and just before the application in question was submitted, a field gate and extended access was constructed in preparation for the future development of the site. This is not an established vehicular access, the suggested long established access is only now pedestrian and has never been in constant use.

I note that the statement made in the report submitted by Kenny Fearnside, Transport Planning Ltd, is inaccurate :

....' Green Lane and Church Road have historically provided unfettered access to the Gardeners Cottage and Stables (now demolished) as well as for garden maintenance etc. It is clear therefore that the proposed development site and the proposed construction of the single dwelling house would result in no additional access to Green Lane nor additional traffic on Church Road as there is a long established right of access'.

This proposed development would most certainly add an additional access onto Green Lane and at the same time additional traffic of up to three cars as proposed in the Design and Access Statement. The verges may well be in *the ownership of the applicants,* however, permission to cross over them to form a vehicular access still requires permission from the Highways/Transport Department of Midlothian Council under The Roads Scotland Act 1984.

Green Lane is a single track, private road and unable to accommodate two-way traffic flow. There are real concerns over this proposal and local road safety issues. The proposed vehicular access is close to a blind bend on Green Lane, which means that there will be little visibility for any vehicles using the Lane. The lane is also unlit. The suggestion of creating passing places is simply not feasible without removal of hedges and encroachment onto neighbouring owned land. Some of the passing places suggested in the photographs accompanying the report, are private driveways, which cannot be relied upon as formal passing places.

The access from Green Lane onto Church Road is also hazardous because of restricted sightlines for drivers. Church Road is narrow and has sections which are unable to accommodate two-way traffic flow and has no separate pedestrian facilities. It is not a route capable of increased traffic flow and is already used as a short cut by many drivers travelling into Lasswade. Any further development in Green Lane would simply exacerbate this problem. These road safety issues alone warrant refusal of this application.

#### Provision of adequate Roadside Drainage

It is unclear from the supporting information how the driveway and parking area will be created and surfaced. Two parking spaces plus a third visitor space are proposed, these will also require a turning circle to facilitate egress from the property in forward gear. There will be the potential to create runoff onto Green Lane, which the applicants have not addressed in their statements. If the house is designed on eco-standards then all surfaces should be porous, this construction detail has not been made clear. The entrance drive way should also have a serviced bell mouth, to allow for passing traffic and for the correct visibility. This cannot be undertaken given the space available at this point in Green Lane.

The present appearance of private roads, lanes and paths in the Kevock/Green Lane area is predominantly rural and in keeping with the surrounding historic buildings and character of the Conservation Area. A new house with associated tarmac surfacing and concrete kerb stones will have an adverse impact on the visual amenity of Green Lane.

Barony House and its historic garden grounds, has over the past 15 years been systematically carved up for development by one property developer. An article in the Scotsman Newspaper in February 2005 reported on the ensuing row over the then owners of Barony House, (Mr. and Mrs. N. Brown) 'who want to build a modern house on part of the five-acre site in Lasswade, Midlothian. They want to construct an L-shaped house on the land in which to "downsize" when their children leave home. The new house will have a roof made of sedum, which will help it blend in with the area. "There are five acres of grounds and we are only looking at using a small corner of that." But the plans are opposed by Lasswade and District Civic Society, which believes it would "adversely affect the unique architectural character" of Barony House. The group also argued that granting planning approval would set a precedent for more houses to be built in the grounds.' Doesn't History always have a way of repeating itself !!

This proposal contributes nothing to the setting and character of Green Lane. It willfully detracts from the essence of the Conservation Area as a whole and from the A-listed Barony House, which is one of Midlothian's most important historic houses. The 'Secret Garden' as the applicants describe it should simply be left as that, a garden, and a use it has enjoyed since 1781 !

There is no justification for yet more development of this nature in Green Lane. The Superseded Review Statement provides no further useful information in support of the grant of consent for this proposal. I would therefore respectfully suggest that the Planning Decision made on 12<sup>th</sup> December should be upheld.

Yours sincerely



Sarah Barron BSc MPhil, CMLI.

# ACKNOWLEDGED 07.01.2020

Laureldene, 9 Kevock Road, Lasswade, Midlothian, EH18 1HT

Mr. Peter Arnsdorf Planning Manager, Midlothian Council, Fairfield House, 8 Lothian Road, Dalkeith, EH22 3ZN

EH18 1HT	
CORPORATE RESOURCES	
RECEIVED 07 JAN 2020	
1R	a January 2019.

Dear Mr Arnsdorf,

# Local Review Body: Planning Application Ref 19/0061/DPP- Erection of dwellinghouse and associated works at Land to South East of Orchard House, Green Lane, Lasswade.

Thank you for your letter of 12th December regarding the above planning application and its referral for reconsideration to the Local Review Body on 18<sup>th</sup> February 2020.

Our property on Kevock Road has a rear access onto Green Lane which I use regularly and as such I have legitimate concerns regarding this application. I would strongly request that the review body take recent and past history into account when considering this appeal.

<u>ENV7 Landscape Character</u> The applicants have previously damaged the character of the area initially carving up the grounds of B listed Barony House and subsequently initiating the languid construction of Orchard House an unattractive modern building totally and completely out of character with the area. The replanting of trees has never been carried out on this site despite this being a condition of the permission. It is of notable concern that history may repeat itself.

**Access & Road Safety** You will be aware that access and road safety is a major issue and contrary to claims the access is not and never has been an established vehicular access on this particular boundary. The suggestion of creating passing places on Green Lane is unrealistic without causing further damage to vegetation & the nature of the lane <u>ENV11 Woodland, Trees and Hedges</u>

#### ENV15 Species and Habitat Protection and Enhancement

There is a complete disregard in this application of any reference to local wildlife and its protection as a result of the proposed development.

The area of the proposed development is recognised as a Conservation area, one of considerable historic interest, and it is of great concern that the approval of this application will set a precedent and act as a catalyst not only for the reopening of the previously declined development at Coppertop but also further development on Green Lane, all of which would undermine <u>ENV1</u> <u>Protection of the Green Belt</u>. Such development would only serve to call for further tree felling all of which is contrary to policy ENV 11.



#### Sent: 16 December 2019 11:31 To: Peter Arnsdorf <<u>Peter.Arnsdorf@midlothian.gov.uk</u>> Subject: LRB Ref 19/00610/DPP

Dear Sirs,

Further to the application to erect a dwelling house south east of Orchard House Green Land, Lasswade we still have the same reasons for opposing this application.

Should the applicant or the Council provided the necessary funding to make sure the roads, infrastructure and maintenance of the area and amenity is properly funded then we would reconsider the objection. If planning is granted a specific local order should be made to ensure this work is completed.

In addition to the previous points it is of note that the area is large and the owner is now requesting a second house having sold the first Orchard House presumably for profit. This plot would still leave room as a serial plot at a later date simply compounding the problems a lack of resources causes.

The Scottish Government has only recently confirmed by letter and email that the area will not be provided with a fibre connection so not only will any additional houses reduce the already very poor telephone based broadband but the quality of phone connections using the historic cabling system continue to deteriorate.

The roads are growing more congested with the traffic from existing Green Lane homes and businesses, eg B&B etc, making the likely hood of a serious accident at the blind junction high. More new houses will compound the problem further unless action is taken. Indeed the number of times a reversing manoeuvre is now required due to the greater ingress and egress of the traffic is considerable. In the winter when the roads are not fully illuminated the down hill junction becomes slippy plus it is a blind corner creating yet further risk. Today traffic was unable to pass over Church Road due to ice, Church Road is a AM and PM rat run resulting in the road being closed. The new building or buildings would increasing the traffic and for safety would require suitable gritting and maintenance.

There is no footpath on either road so the road width is reduced by pedestrians, pets, cyclists and horses often in pairs, creating major hazards.

The applicant owns the private road Green Lane that leads to Church Lane so could have put in place or planned suitable processes to alleviate many of these concerns. There has been plenty of opportunity to alleviate the problems the second house will cause but no consideration is made.

A full in depth review by Midlothian will highlight the many numerous reasons why this application should be rejected.

Regards

**V** Williamson

Vernon M Williamson

Mr Peter Arnsdorf Planning Manager Midlothian Council Planning Department Fairfield House Lothian Road Dalkieth EH22 3ZN

CORI	PORATE RESOURCES
FILE:	EN 00610 DPD
RECEIVED	0 8 JAN 2020
	MAC

3 January 2020

Dear Mr Arnsdorf,

#### The Planning Application Ref 19/00610/DPP Appeal and Review Statement

I would like to make the following points to address the misleading nature of this appeal.

1. **APT Planning and Development**, who prepared the Review Statement on behalf of Mr and Mrs Brown, state that ENV1 and associated Green Belt policies should just be ignored in this case. They feel that policies which have been carefully introduced by Midlothian Council to protect the Green Belt should not apply to the proposed development. They might like to read Midlothian Local Development Plan 2017, paying special attention to Sections 5.1.1 to 5.1.5, where a full explanation of ENV1 is clearly stated. It is perfectly clear that this development does not conform to ENV1 and certainly does not 'warrant an exception being made'.

2. The appeal site was a beautiful orchard with a large number of mature trees (described as 'vacant' by APT) which has now been 'flattened' to accommodate the proposed development. Please see **enclosed photographs**, the Google Earth image showing the plot prior to the tree felling and clearly, **no access road**. The other photograph was taken while the tree felling was in progress and prior to the 'earth flattening'. Compare with the photograph, taken from a similar angle, in the Review Statement. Wholesale destruction of mature trees and earth moving has already happened in the applicants' assumption of achieving planning permission. The proposed dwelling will be clearly visible from the road and will be detrimental to Green Lane. Any re-planting will take generations to recover the woodland already lost, leaving a geometric, box-shaped structure in plain sight.

3. The criticism by APT, Mr and Mrs Browns' consultants, of the Planning Department is rather strange. A proactive approach, on their part would seem to have been the correct method of communication.

4. In the appeal APT consultants state that:

'the site at Green Lane already benefits from existing access bringing in vehicles from the south end of the site.'

**This is incorrect.** Historically and through personal experience as a resident of Green Lane for over 30 years, there has never been vehicular access to the proposed site from Green Lane. Vehicular access has only been possible since the trees bordering the plot were cut down a few months ago with pedestrian access via a small gate also a recent addition. The entire report from **Transport Planning Ltd** commissioned by Mr and Mrs Brown is misleading and should be ignored.

This recently added access to the site is on a blind corner and poses a hazard to motor vehicles and pedestrians alike. It will not create 'a safe and pleasant environment.'

5. The appeal makes mention of Orchard House, situated within the grounds of Barony House, which Mr and Mrs Brown started to build but unfortunately left as a metal structure and an eyesore for a number of years. It cannot in all honesty be described as an improvement to the area around Barony House. In fact, just the opposite, with the general opinion, that it jars with the cottage and main house.

6. APT admits that the developers **'cannot justify the proposals in line with ENV1.'** Describing the position of the proposed development as 'an anomaly' in the Green Belt is quite ridiculous. The site is within the Green Belt and in an area of natural beauty. Green Lane is an oasis of woodland connected to the Esk Valley and a sanctuary for wildlife. This area is under threat from over development and must be protected under the MLDP, adopted by Midlothian Council in November, 2017. Otherwise, what is the point of the MLDP?

7. Mr and Mrs Browns' Review Statement, prepared by their consultants APT, has not addressed any of the large number of objections. In fact, some of the content seems to support the position of the objectors, quoting the **South East Scotland Strategic Plan**, for instance. The Review Statement is full of incorrect information, vague assertions and misleading statements and must be considered as flawed.

Sadly, I don't have the benefit of professional consultants and therefore I hope that the points raised in my reply to the APT's Review Statement are clear and relevant. If not, please feel free to contact me.


Yours sincerely,


Steven Donald Nether House Green Lane Lasswade EH18 1HE





https://www.google.com/maps/@55.8815597,-3.1241896,308m/data=!3m1!1e3





19916

Green

GreenLn

P

1

Aerial view of Green Lane, showing no vehicular access to the proposed development. Please note that many, mature trees that have been needlessly cut down. This is an absolute tragedy! We should be protecting our woodlands, not destroying them. I think an explanation is needed.

Church Rd

Irch Rd



# ACKNOWLEDGED 30.01.2020

Professor & Mrs. D.E Sugden

# 7A Mavisbank Grange, Loanhead, EH20 9SZ

Mr.P Arnsdorf
Planning Manager
Midlothian Council
Fairfield House
8 Lothian Road
Dalkeith EH22 3ZN

Dear Mr Arnsdorf,


#### Application Reference Number 19/00610/DPP.

The above planning application has just come to my attention and having lived in Kevock Road for 26

years I wish to lodge my objection to this application on the following grounds:

The new house contravenes the Midlothian Local Development Plan (2017), Policy ENV1: Protection of the Green Belt, which states that 'Housing will normally only be permissible where it is required for the furtherance of an established Green Belt activity. The applicant will be required to show the need for the new dwelling is permanent and cannot be met within an existing settlement.' This policy has already been used by the Council to refuse other recent local development applications. This application is also in contravention of ENV19: Conservation Area Policy, which clearly states that 'Within or adjacent to a Conservation Area, development will not be permitted which would have any adverse effect on its character and appearance'. In the selection of site, scale, choice of materials and design, new buildings, must preserve or enhance the character and appearance of the Conservation Area. In my opinion the siting of the new house is detrimental to the adjacent Grade A Listed building, (Barony House), as it is located within the historic curtilage of the building's policies and is visible from the garden ground, it will therefore will have an adverse visual effect on the immediate locality. The proposed building's scale, design and materials are not in keeping with nor do they reflect the architectural design of other properties in the area. The applicant has already removed a considerable number of trees in anticipation of development going ahead, which is in direct infringement of policy ENV11 and there is nothing to stop the further felling of trees on this site and along its boundary. Access and egress from the new house will be in conflict with the existing road pattern in the area which is rural in nature, single track and is close to reaching its vehicular capacity. The local junction with Church Lane is now a matter of concern to local drivers. In my opinion this application is in appropriate for the locality and should be refused on the above grounds.

Yours faithfully



26 January 2020